Arizona Game and Fish Department 2007 & 2008 Fishing Regulations



To report wildlife violators, call Operation Game Thief (800) 352-0700.



"takemefishing"



Janet Napolitano Governor

GAME AND FISH COMMISSION

JOE MELTON Yuma MICHAEL M. GOLIGHTLY Flagstaff WILLIAM H. MCLEAN Gold Canyon BOB HERNBRODE Tucson JENNIFER L. MARTIN Phoenix

Arizona Game and Fish Department

2221 W. Greenway Road Phoenix, Arizona 85023 (602) 942-3000 azgfd.gov

DUANE L. SHROUFE *Director* STEVE K. FERRELL *Deputy Director*

REGIONAL OFFICES

Region I 2878 E. White Mountain Blvd., Pinetop 85935 (928) 367-4281 **Region II** 3500 S. Lake Mary Road, Flagstaff 86001 (928) 774-5045 Region III 5325 N. Stockton Hill Road, Kingman 86409 (928) 692-7700 **Region IV** 9140 E. 28th St., Yuma 85365 (928) 342-0091 Region V 555 N. Greasewood Road, Tucson 85745 (520) 628-5376 **Region VI** 7200 E. University Drive, Mesa 85207 (480) 981-9400

ARIZONA GAME AND FISH DEPARTMENT MISSION STATEMENT

To conserve, enhance, and restore Arizona's diverse wildlife resources and habitats through aggressive protection and management programs, and to provide wildlife resources and safe watercraft and off-highway vehicle recreation for the enjoyment, appreciation, and use by present and future generations.

The Arizona Game and Fish Department prohibits discrimination on the basis of race, color, sex, national origin, age, or disability in its programs and activities. If anyone believes that they have been discriminated against in any of the AGFD's programs or activities, including its employment practices, the individual may file a complaint alleging discrimination directly with the AGFD Deputy Director, 2221 W. Greenway Rd., Phoenix, AZ 85023, (602) 942-3000 or U.S. Fish and Wildlife Service, 4040 N. Fairfax Dr., Suite 130, Arlington, VA 22203. If you require this document in an alternative format, please contact the AGFD Deputy Director as listed above or by calling TTY at 1-800-367-8939.

©2007 Arizona Game and Fish Department Cover photo: www.takemefishing.org

Changes Since 2006

Regulations

- Bag limits are eliminated for striped bass over 30 inches at Lake Powell. Bow and arrow season for striped bass eliminated at Lake Powell. See page 18.
- Bag limits are established for trout, bass and sunfish at City Reservoir. See page 14.
- Bag limits are established for trout, bass, catfish and sunfish at Francis Short Pond. See page 14.
- Bag limits are established for bass and catfish at Stone Dam. See page 14.
- Bag limits and possession limits are eliminated for northern pike at Upper Lake Mary and Stoneman Lake.
- Bag limits are established for striped bass at Lake Mead. See page 18.
- Seasons and possession limits are closed for the following native fish: Headwater Chub, Bluehead Sucker, Flannelmouth Sucker, Little Colorado Sucker and the Zuni Bluehead Sucker. See page 9.
- Year-round artificial fly and lure, barbless hook only regulations are established for rainbow trout at Becker Lake. See page 12.
- South Fork Little Colorado River and Stinky Creek are closed to fishing from Jan. 1, 2008 through Dec. 31, 2008. See page 12.
- Fish Creek, Upper East Fork Little Colorado River and Hayground Creek are closed to fishing through Dec. 31, 2008. See page 12.
- Fossil Creek is closed to fishing through Dec. 31, 2008. See page 14.
- Conklin Creek is closed to fishing through Dec. 31, 2009. See page 12.
- Note: All regulation changes take effect Jan. 1, 2007.

Licenses and Fees

- Be sure to note that all license and stamp fees have increased for 2007. See the license fee table on pages 4-5 for prices.
- Urban Fishing Licenses (Class U) are available at \$9.25 (half price) for the last two months (November-December only) of the license year.
 - Family Combination License (Class K) is a combo hunting and fishing license, which includes trout fishing privileges, is \$54 for the first adult, \$43.20 for the legal spouse, and \$20 for each child. This license can be purchased at Game and Fish offices and online and is only available for residents.
 - Super Conservation Fishing License (Class L) includes General Fishing license, Urban Fishing license and trout fishing privileges. The cost for residents is \$53, or the cost for nonresidents is \$63. This license is available at all license dealers statewide, Game and Fish offices and online.
 - Super Conservation Combination Hunting and Fishing License (Class N) costs \$163 and includes General Hunt license (Class G), Unit 12 A
 (North Kaibab) Habitat stamp, state waterfowl stamp, state migratory bird stamp, over-the-counter archery deer, archery turkey, fall bear and mountain lion tags, plus a Class A General Fishing License, trout stamp and urban fishing privileges. This license can only be purchased at Game and Fish offices and is only available for residents.









Table of Contents

Changes Since 2006 inside front of	cover
Resource Agency Directory	2
Accesible Fishing Opportunities	2
How To Use This Booklet	3
General Statewide Regulations	3
License Information	3
2007 and 2008 Fishing License and Stamp Fees	4
Special Licenses and Stamps	6
Statewide Fishing Regulations	6
Common Violations	8
Statewide Daily Bag and Possession Limits	9
Protected Native Fish	9
General Sport Fishing Seasons-	
Commission Order 40: Fish	9
Special Regulations-Commision Order 40: Fish	
Designated Urban Fishing Program Waters	10
White Mountains	12
North Central	14
Mogollon Rim	16
Colorado River Northwest	18
Colorado Divor Couthwast	20

North Central	14
Mogollon Rim	16
Colorado River Northwest	18
Colorado River Southwest	20
Central	22
Southeast	24
Legal Areas for Live Baitfish	26
Know Your Baitfish	26
Commission Order 41: Amphibians	27
Commission Order 42: Crustaceans and Mollusks	28
Commission Order 43: Reptiles (aquatic only)	28
Arizona Fish Identification	29

Index

Accessible Fishing Opportunities2	F
Amphibian Regulations27	
Angler Code of Ethics7	
Aquatic Reptile Regulations 28	
Arizona Fish Records34–35	
Arizona Game and Fish Commission Rules	F
Arizona Game and Fish Contacts inside front cover	C
Arizona Revised Statutes Title 17–Laws	C
Baitfish Regulations26	H
Bald Eagle Closures42	H
Boating and Watercraft Information 38	F
Changes Since 2006 inside front cover	"
Common Violations8	L
Crayfish6, 7, 28, 39, 47	L
Crustaceans and Mollusks Regulations	L
Definitions45, 48	
Fish Identification	
Fish Weighing Scale Locations	
Fishing Clinics	
Fishing Waters	
Central Arizona22–23	
Colorado River Northwest	
Colorado River Southwest	L
Mogollon Rim 16–17	L

Where to Fish in Arizona 33
Arizona State Fish Records 34
Record Fish Entry Form 36
Fish Weighing Scales
Watercraft Regulations
Hitchhiking Plants and Animals
Fish, Fishing and Your Health40
Health and Environmental Information41
Bald Eagle Fishing Closures42
Youth Fishing43
Arizona Revised Statutes, Title 17 Laws
17-101. Definitions45
17-301. Times when wildlife may be taken;
exceptions; methods of taking45
17-303. Taking or driving wildlife45
17-304. Prohibition by landowner upon hunting;
posting; exception45
17-306. Importation, transportation, release
or possession of live wildlife 46
17-309. Violations; classification
17-314. Civil liability; illegal taking or wounding 46
17-331. License or proof of purchase required;
violation of child support order
17-335. Minors; blind residents47
17-336. Complimentary licenses47
17-340. Revocation, suspension and denial
of right to obtain license; notice; violation;
classification47

17-341. Applying for or obtaining license or permit by fraud or misrepresentation;	
classification	.47
17-342. Colorado river special use permit	.47
Arizona Game and Fish Commission Rules	
R12-4-101. Definitions	48
R12-4-117. Indian Reservations	48
R12-4-305. Possessing, Transporting,	
Importing, Exporting, and Selling Carcasses	
or Parts of Wildlife	48
R12-4-308. Wildlife Inspections, Check	
stations, and Roadblocks	
R12-4-310. Fishing Permits	.49
R12-4-311. Exemptions from Requirement to	
Possess an Arizona Fishing License while	40
Taking Aquatic Wildlife	.49
R12-4-312. Special Use Permits and Stamps for	40
Fishing on Waters with Shared Jurisdiction	.49
R12-4-313. Lawful Methods of Taking Aquatic Wildlife; Restrictions	50
R12-4-315. Possession of Live Fish; Unattended	. 50
Live Boxes and Stringers	50
R12-4-316. Possession, Transportation, or	
Importation of Live Baitfish, Crayfish, or	
Waterdogs	50
R12-4-317. Seasons for Lawfully Taking	
Fish, Mollusks, Crustaceans, Amphibians,	
and Aquatic Reptiles	
R12-4-402. Live Wildlife: Prohibited Acts	.51
R12-4-404. Possession of Live Wildlife Taken on an Arizona Hunting or Fishing License	E 1
R12-4-801. General Provisions	
N12-4-001. UEHEI AI FI UVISIUIIS	.51

2	Fishing Waters (continued)	
7	North Central	14–15
7	Southeast Arizona	24–25
8	Urban Fishing Program	10–11
5	White Mountains	12–13
0	Free Fishing Day	
er	General Sport Fishing Seasons	9
6	General Statewide Regulations	
6	Health and Environmental Information	
2	Hitchhiking Plants and Animals	
8	Hook and Line Methods	
er	"Kids Catch" Photos	
8	Lead and Fishing	41
7	Legacy Pledge	43
8	Licenses	
8	Family Fishing License	5
2	Fees	
7	Lifetime Fishing License	
3	Lost	
-	Pioneer Requirements	
3	Revocation	
9	Where to Buy	
1	Length Limit	7
7	Limits	
,	Live Bait, Capturing	

Live Baitfish26
Monofilament Recovery Program41
Nonresident 4, 8, 45
Operation Game Thief7, 8, 33
Pioneer Fishing License 4, 47
Protected Native Fish
Record Fish Entry Form
Residency
Resource Agency Directory2
Special Regulations10–25
Sport Fish and Wildlife Restoration Programs
Stamps
Colorado River Special Use4, 6, 18, 20 Fees4-5 Lifetime Trout Stamp4 Trout Stamp4, 6 Two Pole Stamp4, 6 Utah Lake Powell Stamp4, 6, 18 Where to Buy3 Transportation and Storage of Fish7
Urban Fishing Program 10, 11, 22, 23, 24, 25
Violations8
Watercraft and Motor Restrictions 38
Where to Fish in Arizona 33
Whirling Disease41
Youth Fishing 43

Resource Agency Directory

Purchase a Fishing License on the Web.....azgfd.gov or call toll-free......(866) 462-0433 For the Weekly Fishing Report on the Web.....azgfd.gov or call(602) 789-3701 To Report a Game or Fish Violation (800) 352-0700 **To Report Vandalism or** Livestock Depredation.... (800) VANDALS (826-3257) For Fire Restrictions and/or Closures on State and Federal Lands in Arizona or New Mexico on the Web..... www.fs.fed.us/r3/fire or call toll-free...... (877) 864-6985 Apache-Sitgreaves National Forests (928) 333-4301 Coconino National Forest (928) 527-3600 Coronado National Forest (520) 670-4552 Kaibab National Forest(928) 635-8200 Prescott National Forest(928) 443-8000

U.S. Bureau of Land

Management State Office

on the Web	www.az.blm.gov
or call	(602) 417-9200

Arizona State Parks State Office

Anzona State Farks State Onice
on the Webwww.azstateparks.com
or call
• Alamo Lake State Park(928) 669-2088
Buckskin Mountain State Park(928) 667-3231
• Cattail Cove State Park (928) 855-1223
Dead Horse Ranch State Park (928) 634-5283
• Fool Hollow Lake Recreation Area (928) 537-3680
• Lake Havasu State Park(928) 855-2784
• Lyman Lake State Park (298) 337-4441
• Patagonia Lake State Park (520) 287-6965
• Red Rock State Park(928) 282-6907
• Roper Lake State Park (928) 428-6760
• Slide Rock State Park (928) 282-3034
U.S. Fish and Wildlife Service
on the Webhttp://southwest.fws.gov
or call(505) 248 6911
U.S. Fish and Wildlife Service, Arizona
Fisheries Resources Office(928) 367-1953
Bill Williams River National
Wildlife Refuge(928) 667-4144
Havasu National Wildlife Refuge (760) 326-3853
Imperial National Wildlife Refuge (928) 783-3371
Lake Mead National Recreation Area
on the Webwww.nps.gov/lame
or call

Accessible Fishing Opportunities



Bartlett Lake

Rattlesnake Recreation Site, 21 miles east of Cave Creek

Parking, restrooms, fishing piers

Becker Lake

- 2 miles west of Springerville
- Parking close to shoreline

Big Lake

29 miles south of Eagar

• Parking, restrooms

Black Canyon Lake

18 miles southwest of Heber

 Parking close to shoreline, shoreline access

Canyon Lake

LaBarge Cove, 18 miles north of Apache Junction

 Parking, fishing piers, restrooms, picnic facilities

Crescent Lake

- 29 miles south of Eagar
- Parking, restrooms

Fain Lake

City of Prescott Valley

Restrooms, paved fishing access

Fool Hollow Lake

- 4 miles west of Show Low
- Parking, restrooms, fishing dock

Kaibab Lake

- 2 miles north of Williams
- Designated fishing pier

Lake Havasu

Mesquite Cove and Site Six, near Lake Havasu City

Parking, restrooms, fishing piers

Havasu Springs, Parker Dam at Havasu Springs Resort Take-Off Point, Parker Dam

Lake Mary, Upper 17 miles south of Flagstaff on Lake Mary Road

Designated access at the Narrows

Lake Mohave

Katherine Landing, 5 miles north of Bullhead City

· Restrooms, fishing pier

Lake Powell

- Wahweep, 5 miles north of Page
- Developed fishing pier

Lynx Lake

7 miles east of Prescott

Fishing pier, interpretive trail, parking, restrooms

Mittry Lake

14 miles north of Yuma

· Parking, fishing jetty, asphalt trail

Nelson Reservoir

7 miles southwest of Springerville

• Parking, fishing ramadas, restrooms

Parker Canyon Lake

30 miles southwest of Sierra Vista

Parking, restrooms, fishing piers

Patagonia Lake

10 miles east of Nogales

• Parking, restrooms, dock

Riggs Flat Lake

- 15 miles southwest of Safford
- Parking, trail access to shoreline

Roper Lake

- 6 miles south of Safford
- Accessible dock, restrooms, parking

Rose Canyon Lake

- 30 miles north of Tucson
- Parking, restrooms, shoreline access

Saguaro Lake

Butcher Jones Cove, 20 miles north of Mesa

- Parking, restrooms, fishing piers
- Keyhole Road, 20 miles north of Mesa • Picnic facilities

Topock Marsh

Catfish Paradise, 4 miles north of Golden Shores

• Restrooms, boat ramp

Willow Springs Lake

- 15 miles west of Heber
- Parking, restrooms

Woodland Lake

Pinetop/Lakeside

- Parking, restrooms, fishing dock
- All 20 designated Urban Fishing Lakes
- Consult the 2007 or 2008 Urban Fishing Program brochure

How To Use This Booklet

This booklet contains the information you need to legally fish in Arizona. Please consult regulations carefully before fishing. Regulations differ on many bodies of water, so be sure to follow the steps below before you go fishing:

1. Make sure that you have read and are familiar with the infor-

mation on General Statewide Regulations (pages 4-8) concerning the requirements for licenses, stamps, bag and possession limits, gear and bait restrictions, harvest methods and common violations.

- 2. Review the General Sport Fishing Seasons— Commission Order 40: Fish (page 9) for information on daily bag and possession limits for each species that applies to all fishing waters statewide.
- 3. Consult the statewide map, right, to find your fishing area of interest. Note: Urban Fishing Program waters are listed separately on pages 10-11.
- 4. Locate your fishing area of interest in the Special **Regulations**-Commission Order 40: Fish (pages 10-25). Now look

to see if the body of water you will be fishing is listed, then note any Special Regulations that apply such as catch limits, length limits, seasons, method of take, bait and hook restrictions, closed areas, or other restrictions.

5. If specific references to a body of water, species, catch limits, length limits, seasons, method of take, or other restrictions are not made in the Special Regulations for a particular body of water, then General Statewide Regulations and General Sport Fishing Seasons apply.

It is the angler's responsibility to know what regulations apply to the body of water they are fishing. New or changed regulations for 2007 and 2008 are summarized on the inside front cover.

License Information

License Requirements

• A valid fishing or combination license is required for resident and nonresident anglers 14 years of age or older fishing any public accessible water in Arizona.

Youth under the age of 14 and blind residents do not need to pur-

chase a state fishing license to fish in Arizona.

• All required licenses, permits and/or stamps must be in possession while engaging in fishing.

· A valid fishing or combination license is required for take of frogs, waterdogs, crayfish and softshell turtles. See Commission Orders 41 (Amphibians), 42 (Crustaceans and Mollusks) and 43 (Reptiles) on pages 27-28 for regulations on open and closed areas, methods of take, seasons, and bag and possession limits.

· Licenses expire on the date printed or written on them. No license is transferable.

Arizona Fishing Licenses Are Not Required When

 Fishing any public water on free fishing days, Saturdays, June 9, 2007, and June 14, 2008.

Colorado River Northwest North p. 18 Central p. 14 White Mogollon Mountains p. 12 Rim p. 16 Colorado River Central Southwest p. 22 p. 20 Southeast p. 24

> Registered and participating in a Department sponsored fishing clinic.

· Fishing private waters, tanks, or ponds with permission of the property owner.

Where to Buy Licenses and Stamps

Online at azgfd.gov

 340 license dealers statewide (includes many local sporting goods stores, bait and tackle shops, major retailers, and convenience stores)

- Arizona Game and Fish Department offices
- Call toll-free (866) 462-0433

2007 & 2008 Fishing License and Stamp Fees

Licenses and stamps available at all locations and online (azgfd.gov)

All fishing and combo hunt and fish licenses listed are valid for all aquatic species, including trout, unless otherwise noted.

FISHING LICENSES	DECIDENT	NON DECIDENT
FISHING LICENSES	RESIDENT	NON-RESIDENT
General Fishing, Class A (valid all species except trout)	\$ 23.50 ¹	\$ 70.25 ¹
Urban Fishing, Class U	\$ 18.50 ²	\$ 18.50 ²
Combo Hunt and Fish, Class K	\$ 54.00	\$ 225.75
Youth Combo Hunt and Fish ³ , Class F	\$ 26.50	\$ 26.50
One Day Fishing, Class D	\$ 16.25	\$ 17.25
5 Day Fishing, Class C	not available	\$ 32.00
4 Month Fishing, Class B	not available	\$ 39.75
Super Conservation Fishing, Class L (Class A + Urban + Trout stamp)	\$ 53.00	\$ 63.00
Colorado River Only Fishing, Class E	not available	\$ 48.75
FISHING STAMPS ⁵	RESIDENT	NON-RESIDENT
Trout Stamp (validates General Fish, Class A, for taking of trout)	\$15.75	\$ 57.75
Two-Pole Stamp	\$ 6.00	\$ 6.00
N Additional Fishing Day Stamp⁴	\$ 8.00	\$ 9.00
Colorado River Stamp — California	\$ 3.00	\$ 3.00
Colorado River Stamp — Nevada	\$ 3.00	not available
Lake Powell Stamps and Permits	\$ 8.00 ⁶ (UT Lake Powell Stamp)	\$ 3.00 (AZ Lake Powell Stamp)

Notes:

NEV

1. The fee for the Class A license issued in November or December, of the year for which the license is valid, is half price: \$11.75 for residents; \$35.13 for non-residents.

2. The fee for the Class U license issued in November or December, of the year for which the license is valid, is half price: \$9.25 for residents and non-residents.

3. For youth less than 21 years of age. Youth Combination Hunt and Fish license fees apply before and throughout the calendar year of their 20th birthday.

4. This new stamp adds an additional, consecutive day to a One Day fishing license. The stamp (or stamps) must be purchased prior to the expiration of the One Day license.

5. Includes actual stamps purchased from license dealers or computer-generated stamp privileges issued by Game and Fish department offices or online.

6. The UT (Utah) Colorado River Stamp (reciprocal permit) validates an Arizona resident fishing license, allowing an Arizona angler to fish all of the Utah portions of Lake Powell. This stamp is available from Utah license dealers.

Licenses Available Only at Arizona Game and Fish Offices

LIFETIME LICENSES

Available only to Arizona residents. License valid for lifetime. Fee schedule varies by license type and age. For more information, visit azafd.gov and type "lifetime license" in the search box.

- General Fishing, Class A valid all species except trout
- General Hunting, Class G
- Combo Hunt and Fish, Class F valid all species
- Trout Stamp validates Class A for taking of trout
- · Wildlife Benefactor includes Combo Hunt and Fish privileges

COMPLIMENTARY LICENSES

Must meet criteria to qualify for free license that includes Combo Hunt and Fish and Urban Fishing privileges.

Pioneer

Person must be 70 years of age or older, plus 25 consecutive years as a bona fide Arizona resident immediately preceding application for license.

Disabled Veteran

Person must show certification from the Veteran's Administration confirming permanent service connected disabilities rated as 100% disabling, plus one or more consecutive years as a bona fide Arizona resident immediately preceding application for license.

2007 & 2008 Family and Super Fishing and Combination Licenses

The new Family and Super Conservation licenses for 2007 and 2008 are designed to help you maximize your recreational dollar. See the cost-saving breakdowns below to determine what license packages are best for you.

Licenses Available Only at Arizona Game and Fish Offices and Online (azgfd.gov)

FAMILY LICENSES

These are great values for married couples and parents with children under age 18. The first adult pays full license price, a legal spouse receives a 20-percent discount, and license fees are greatly discounted for every child in the immediate family under age 18.

Eligibility: Residents only. Licenses may be purchased at any Game and Fish office and online. Family licenses may be issued to members of an immediate family residing in the same household. Immediate family means one adult, or two adults who are married to each other, and their children under age 18, including adoptive children, stepchildren, foster children, and other children for whom they are legal guardians.

Family License Class What It Includes		Primary Adult ¹	Legal Spouse	Each Child	Family Of 4 Total Price
Fishing (Class I)	General Fish license (A), and Trout Stamp	\$ 36.25	\$ 29.00	\$ 2.00 ²	\$ 69.25 <i>(Save \$62)</i>
Combo Hunt and Fish (Class K)	Combo Hunt and Fish license (F)	\$ 54.00	\$ 43.20	\$ 20.00 ³	\$137.20 <i>(Save \$24)</i>

SUPER CONSERVATION LICENSES

These super package deals combine multiple licenses, stamps and tags to create outstanding values for avid anglers and hunters.

Eligibilty: Residents and non-residents may purchase Super Conservation Fishing licenses (Class L) at any statewide license dealer, any Game and Fish office, or online. The Super Conservation Hunt and Super Conservation Combination Hunt and Fish licenses are available to residents only, and may only be purchased at Game and Fish offices.

	Super Conservation License Class	What It Includes	Resident	Non-resident
N	Super Fishing (Class L)	General Fish license (A), Urban Fishing license (U) and Trout Stamp. Good for all waters and all fish species statewide.	\$ 53.00 (Save \$5)	\$ 63.00 (Save \$84)
N	Super Combination Hunt and Fish (Class N) ⁴	All Class L Super Conservation fishing privileges and General Hunt license (Class G), Unit 12 A (North Kaibab) Habitat stamp, state waterfowl stamp, state migratory bird stamp, over-the-counter archery deer, archery turkey, fall bear and mountain lion tags.	\$163.00 <i>(Save \$50)</i>	not available

Notes:

NEW

NEV

- 1. A Primary Adult license must be purchased before a spouse or child license can be issued.
- 2. A Child is defined as at least age 14 during the license year, but under the age of 18 at the time of purchase to be eligible for the same license year.
- 3. A Child is defined as at least age 10 during the license year, but under the age of 18 at the time of purchase to be eligible for the same license year.
- 4. Super Combination Hunt and Fish (Class N) licenses are not available online.

Special Licenses and Stamps

License dealers sell stamps that must be affixed to the back of a valid fishing or combo license and signed. Stamps purchased from Game and Fish department offices, or online, are computer-generated stamp privileges that are printed on the fishing license or are issued on a separate license form.

Trout Stamp The department stocks trout in many selected waters throughout the state. The resident or nonresident trout stamp is required to validate the Class A, general fishing license or lifetime license for all persons who take or attempt to take trout. All other license categories (Class B through U) cover all fish species including trout.

Two Pole Stamp The \$6 two-pole stamp is an optional stamp that validates a valid fishing license for simultaneous fishing that is the taking of fish by no more than two lines (poles) and not to exceed two hooks or two artificial lures or flies per line.

Additional Fishing Day Stamp The new resident and nonresident additional fishing day stamp(s) can be purchased to extend a Class D One Day license to two or more consecutive fishing days.

Colorado River Special Use Stamps and Utah Lake Powell Stamps Note: Fishing privileges on Colorado River boundary waters common to Arizona and an adjoining state are mutually agreed upon by the two states. It is your responsibility to know which state you are fishing in and the regulations that apply to the waters that you are fishing.

These stamps are required to validate an Arizona fishing license when fishing from a boat on any waters that form mutual boundaries between Arizona and California, or Nevada, or when fishing from the California, or Nevada, shorelines of these waters.

A Utah Lake Powell stamp (reciprocal permit) <u>validates only an Arizona</u> <u>resident fishing license</u> to fish in the Utah portions of Lake Powell. An Arizona Lake Powell stamp validates <u>only a Utah resident fishing license</u> to fish in the Arizona portions of Lake Powell.

Lost Your License? If you lose or damage your license, you can get a replacement at any license dealer or Department office. You will be required to complete an "Affidavit for Duplicate License" form and pay a \$4 replacement fee. You will be issued a duplicate license of the same type. Stamps cannot be replaced; they must be repurchased.

Statewide Fishing Regulations

This synopsis of fishing regulations is prepared for convenience only. The regulations are valid for two years, 2007 and 2008. For specific laws and regulations relating to fishing, see Arizona Revised Statute, Title 17 Laws, and Arizona Game and Fish Commission Rules, most of which are included on pages 45-51.

Hook and Line Methods

- Anglers may use only one line or pole with no more than two hooks. An artificial lure is considered one hook.
- The exception to the use of one line or pole is when an angler purchases a two-pole stamp that allows the angler to fish with two poles or lines
- 6 Arizona Game and Fish Department azgfd.gov

simultaneously. In no case are more than two lines allowed to be used simultaneously.

- Fishing lines must be constantly attended and in immediate control.
- The hook, fly or lure must be used in such a manner that the fish voluntarily attempts to take it in its mouth.
- For artificial fly and lure waters, check the *Special Regulations* to determine if hooks must also be barbless or single barbless hook only.
- Asingle barbless hook is a fish hook with a single point, without barbs on or which barbs have been removed or bent completely closed. Regulations limiting tackle to single barbless hooks do not eliminate the angler's option for simultaneous fishing as defined. Anglers may use a single line with no more than two single hooks, as with a primary hook and a dropper hook or fly.

Capturing Live Bait (includes legal baitfish and crayfish only)

- Live bait may be taken by minnow trap, dip net, cast net, pole and line, handline, crayfish net or seine.
- Cast nets shall not exceed a 4-foot radius (or an 8-foot diameter).
- Seine nets shall not exceed 10 feet in length and 4 feet in width.
- Landing nets or dip nets may be used for the capture of baitfish or crayfish or only to land a legally hooked fish.
- Any unattended traps or devices used to catch or hold aquatic wildlife or fish must have attached water resistant identification legibly bearing the name, address, and fishing license number of the person using the device.
- All aquatic wildlife taken incidentally while capturing live bait with nets or traps must be returned immediately and unharmed to the water after being caught.
- All legal baitfish and crayfish caught must be for personal use only and are not to be sold or used for commercial purposes.
- Live baitfish may be used only in areas approved for certain species (see page 26).

Daily Bag and Possession Limit

- The daily bag limit is the maximum number of fish that may be legally caught and reduced to possession in one day. Once you catch a fish and do not release it, it now counts toward your daily possession limit. This includes any fish you catch and give away to someone else. Daily limits are for 24-hour periods (midnight to midnight). Possession limits are the same as daily limits unless otherwise noted (including waters listed under the *Special Regulations*).
- No person shall have in their possession (in the field, in camp, in transit, or at permanent residence) more than one daily limit of any fish species. Fish are in an angler's possession whether on hand, in cold storage, in transport, at home, or elsewhere under their ownership.
- An angler may take daily limits of several types of fish per day. Daily catch limits apply to all Arizona waters fished that day. An angler who has taken and kept a limit of fish may not continue to fish for the

same species that day. Additionally, an angler who has taken and kept a limit of fish may not continue to fish on subsequent days, unless the angler has first consumed or given away all or a portion of the possession limit.

- Where only catch-and-release fishing is allowed, fish must be returned unharmed immediately to the water after being caught.
- Unlicensed youth under the age of 14 and unlicensed blind residents may take and keep only one-half the bag and possession limit of trout established for each water. For all other legal fish species, youth under the age of 14 and blind residents may take their own separate limits as established for each species.

Closures to Fishing

From time to time the Commission closes an area to fishing. The Commission is very cautious about when to use this tool. Some extremely sensitive areas may be permanently closed to fishing, some areas that have sensitive wildlife nesting seasons may be seasonally closed to fishing and some areas (streams) being actively restored may be temporarily closed to fishing. The Commission uses this tool sparingly.

Length Limits

Most fishing waters in Arizona do not have length limits. Check the *Special Regulation* waters (including *Designated Urban Fishing Program* waters) to determine if length limits apply to species found in the water you wish to fish. A minimum length means that a fish shorter than a designated length must be returned to the water unharmed immediately after be-

Help Keep The Balance

Don't dump your bait bucket back in the water. Don't release fish, tadpoles or crayfish into the wild. Because it:


- Is unlawful
- Spreads diseases and parasites
- Upsets predator/ prey balance
- Reduces fishing
 opportunity

Unauthorized stocking of fish and aquatic wildlife is illegal! Rewards are available up to \$1,000

Report illegal stockings Call toll free 1-800-352-0700 Operation Game Thief ing caught. A slot length limit or protected length range means that fish within a designated length range must be returned to the water unharmed immediately after being caught. Fish that are shorter or longer than the protected length range may be kept.

How to Measure the Length of a Fish

- 1. Place the fish flat on its side with the jaw closed.
- 2. Squeeze the tail fin lobes together to produce the maximum length.
- 3. Measure in a straight line from the tip of the snout to the extreme tip of the tail.
- 4. Where length limits apply, you must release unharmed all fish not measuring within the legal length limit.



Transport and Storage of Fish

- Anglers may transport up to a possession limit of any fish species.
- It is illegal to transport live fish, including in live wells or other containers. All fish must be killed or released before transportation from the body of water. This does not apply to some live baitfish. See page 26 for *Live Baitfish Seasons and Regulations*.
- Fish must be transported in a way that they can be counted and species of fish can be identified. All fish must have a piece of skin attached to the carcass or fillets so species can be determined. If minimum, maximum or slot length limits apply to the species, the head, tail and skin must be intact so fish length and species can be determined.

An Angler's Code of Ethics

- 1. I will help protect the outdoors. I will not litter. I will pick up and properly dispose of all fishing line, bait containers, fish remains and other trash.
- 2. I will respect other people's privacy and fishing space. I will fish quietly so I don't frighten fish or disturb people.
- 3. I will buy and carry a valid fishing license or combination hunt and fish license if I am 14 years old or older.
- 4. I will know the fishing regulations including the size and number of fish I can keep. I will abide by these laws and report anyone who violates them to Operation Game Thief (1-800-352-0700).
- 5. I will keep only those fish that I plan to eat. I will carefully release all other fish right away.
- 6. I will properly care for all fish I plan to eat. This means putting them on ice, cleaning them, properly disposing of the entrails, and quickly storing them in a refrigerator or freezer.
- 7. I will share my fishing knowledge and skills with others, particularly kids.



Common Violations

It is each angler's responsibility to protect our fishing heritage. You can help ensure responsible and ethical fishing by reporting violations immediately to our **Operation Game Thief hotline 1-800-352-0700.**

Fish or Take Aquatic Wildlife Without a License or With the Wrong License. In order to fish or take any aquatic wildlife in Arizona, you must have a current year's fishing license, as applicable, in

your possession if you are 14 years of age or over. You should check your license every time that you go fishing or collecting. Remember, a general state fishing license is not valid at designated Urban lakes; you must have a valid Class U (urban) or Class L (super conservation fish) fishing license. Conversely, an urban fishing license is not valid at state waters. (A.R.S. 17-331) page 46

No Trout Stamp. A trout stamp validates a general or lifetime Class A license for the take of trout. This stamp is required for Class A licensees to fish for or possess trout in any water of the state where trout are found. Trout means all species of the family Salmonidae, including grayling. Trout fishing privileges are already included in all other fish and combination licenses. (A.R.S. 17-331) page 46

Unlawful Angling or Fishing with Two Lines (or Poles) without a Two-Pole Stamp. Angling is defined as "the taking of fish by one line and not to exceed two hooks, or by one line and one artificial lure which may have attached more than one hook, or by one line and not to exceed two artificial flies or lures." In order to use two lines at once (i.e. simultaneous angling) you must have a current two-pole stamp affixed to the back of your valid fishing license. (A.R.S. 17-301C) page 45

Fishing with an Unattended Line. Anytime you are fishing your line must be constantly attended and within your immediate control. Before you leave the area, your line must be reeled in and removed from the water. (A.R.S. 17-301C) page 45

Exceed Bag and/or Possession Limit. Fish may only be taken as prescribed by Commission Order for bag and/or possession limit. Please consult Commission Orders for specifics. After you have caught and kept your daily bag limit, it is illegal to continue to:

- Fish for that same species of fish and practice catch-and-release;
- Fish for that same species of fish with the intent of replacing any fish in your bag with a "better fish;" this is also known as culling;

- Fish for that same species of fish with the intent of "helping" another angler get his/her bag limit; or
- Fish for a species of fish if you already have the possession limit for that species (e.g., in an ice chest at camp, or at home in your freezer). (A.R.S. 17-309A15 and 16) page 46

Possess Unlawfully Taken Aquatic Wildlife. Any aquatic wildlife that is unlawfully taken may not be legally possessed. Whether or not you were involved in the illegal taking of wildlife or fish, you cannot legally possess such parts thereof. (A.R.S. 17-309A17) page 46

Obtain License or Permit by Fraud. Only persons who have been a bona fide resident (A.R.S. 17-101, page 44) of Arizona for the previous six months may obtain resident fishing licenses and permits. Factors that may establish residency would include most, if not all of the following: a resident is considered to be someone who primarily or permanently resides in Arizona, possesses an Arizona drivers license and registers their vehicle in Arizona, maintains a home in Arizona, votes in Arizona and pays Arizona resident income taxes. For the purposes of a fishing license, a person cannot be considered a resident of two states at the same time. (A.R.S. 17-341) page 47

Unlawful Possession, Transportation or Release

of Live Fish. Except for designated baitfish, it is illegal for a person to transport live fish away from the waters where caught. It is also illegal to release live fish into a body of water if they did not come from that body of water or without a proper stocking permit. (A.R.S. 17-306 and 17-309A 1, R12-4-315 and R12-4-316) pages 46 and 50

Unlawful Possession or Transportation of Live Crayfish. Except for Yuma County and a portion of La Paz County or under a live wildlife license authority, it is unlawful for a person to import, transport or possess live crayfish other than on or at the body of water where caught. (A.R.S. 17-309A1, R12-4-316) pages 46 and 50

Littering While Taking Aquatic Wildlife. All anglers are responsible for cleaning up after themselves. All camp and shoreline areas should be left clean. Bait containers, wrappers, hooks, line and associated debris constitute litter and should be picked up, packed out, and properly disposed of. Also, all anglers are responsible for the proper care and disposal of their fish carcasses. Shorelines and waterways must be kept as clean as they were found. (A.R.S. 17-309A9) page 46

License Revocation

You can have your fishing and hunting license privileges revoked by the Commission for up to five years for a conviction of:

- unlawful taking or possession of wildlife (including fish)
- careless use of firearms resulting in human injury or death
- destroying or injuring livestock
- acts of vandalism or littering while hunting or fishing
- unlawful entry into a closed area for purposes of taking wildlife
- unlawful posting of state or federal lands
- license fraud

Such revocations may be recognized by other states that are members of the Interstate Wildlife Compact.

You may also be civilly liable for the loss of wildlife to the state (see below). (A.R.S. 17-340) page 47

Civil Liability

Under state law anyone who is found to have unlawfully wounded or killed, or unlawfully possessed any of the following wildlife may be subject to civil action by the Arizona Game and Fish Commission in the form of recovery of the following minimum sums factoring in the current Consumer Price Index for 2006 (updated annually):

Endangered species (includes fish)	\$8,000
Game fish	\$50
(A.R.S. 17-314) page 46	

You May Not:

- Refuse to produce a license or fish for inspection upon request of an enforcement officer.
- Snag or attempt to snag fish except as provided at Alamo Lake and Lake Havasu.
- Attempt to take fish by hand, with or without a hook.
- Use a landing net to capture fish, except to land a legally-hooked fish. Dip or seine nets are only legal for the capture of bait or forage fish.
- Waste game fish by intentionally leaving or abandoning any commonly edible portion of any fish.
- Offer any recreationally caught fish or aquatic wildlife for sale or barter.
- Use electrical devices, explosives, firearms, drugs, chemicals or poison that may kill or injure fish and aquatic wildlife.
- Use or possess live bait in areas or on waters where fishing is restricted to the use of artificial flies and lures only, or where the use of live bait fish is restricted (page 26).

Open Statewide, Jan. 1, 2007 through Dec. 31, 2008

Before you fish any body of water, be certain to review the *General Statewide Regulations* and the *Special Regulations* for the area you intend to fish. Anglers are responsible for knowing what regulations apply to the body of water they are fishing. See azgfd.gov for up-to-date information including any changes.

STATEWIDE DAILY BAG AND POSSESSION LIMITS

The following are the legal fish and general bag and possession limits that apply to all fishing waters statewide. These regulations apply statewide unless site specific Special Regulations (pages 10–26) apply to that body of water. Statewide includes all state and federal refuges, parks and monuments; *open areas do not include any area closed to hunting, fishing, or trapping under A.R.S. sections 17-303 and 17-304 or Commission rules R12-4-301, R12-4-801, R12-4-802, and R12-4-803.*

	LEGAL FISH	DAILY AND POSSESSION BAG LIMITS
for site specific Special Regulations.	Trout (includes rainbow, cutthroat, brown, brook and Apache trout; grayling)	 6 Any combination 3 Any combination. Unlicensed persons under the age of 14 and unlicensed blind residents may take and possess only 3 trout.
Deci	Bass (including largemouth and smallmouth)	6 Any combination
ic Sp	Striped Bass	10
ecif	Walleye	6
e sp	Northern Pike	Unlimited Immediate kill or release
or sit	Catfish (including channel and flathead)	25 Any combination
5 fc	Crappie (white and black)	Unlimited
10-25	White Amur (grass carp)	Unlimited
pages	Roundtail Chub minimum size 13 inches	1
See pa	Sunfishes (includes bluegill, redear sunfish, green sunfish and hybrid sunfish)	Unlimited
	All Other Species (except protected native fish): including, but not limited to, white bass, yellow bass, carp, suckers, buffalofish, bullhead, yellow perch and tilapia	Unlimited

Protected Native Fish

The following native fish are protected statewide and may not be possessed.

Beautiful Shiner Bluehead Sucker Bonytail Chub Colorado Pikeminnow Desert Pupfish Flannelmouth Sucker Gila Chub Gila Topminnow Gila Trout Headwater Chub Humpback Chub Little Colorado Sucker Little Colorado Spinedace Loach Minnow Mexican Stoneroller Quitobaquito Pupfish Razorback Sucker Sonora Chub Spikedace Virgin Spinedace Virgin Roundtail Chub Woundfin Yaqui Catfish Yaqui Chub Yaqui Topminnow Zuni Bluehead Sucker

If any of these protected native fish are incidentally caught, they must be immediately released unharmed. See fish identification section on pages 29–32.

The following bodies of water identified under Special Regulations and Seasons (pages 10–25) have special fishing seasons (R12-4-317), bag and possession limits, size limits or closures that differ from General Statewide Regulations (pages 3–8) or Statewide Daily Bag and Possession Limits (page 9). Only exceptions to General Statewide Regulations and General Sport Fishing Seasons are shown for each area. Unlicensed blind residents and unlicensed persons under the age of 14 may take only one-half the legal limit of trout for each body of water listed.

Designated Urban Fishing Program Waters

The Urban Fishing Program

The Game and Fish Department and parks and recreation departments from 11 cities have joined together to provide enjoyable fishing opportunities for anglers of all ages in urban areas. Waters listed on pages 10–11 are specially designated Urban Fishing Program lakes.

New Urban Pond Management Concept

The Urban Pond management concept was developed in 2005 to provide a quality fishing experience at small fishing waters less than three acres. Four ponds are managed under the Urban Pond concept: Canal Park Pond (city of Tempe), Papago Park Ponds #1-3, Rio Vista Park Pond (city of Peoria), and Steele Indian School Park Pond (city of Phoenix). Urban Ponds are stocked just as frequently as Urban Lakes, however, they are stocked at a lower rate of fish per acre. The daily bag and possession limits for stocked fish is reduced. These management changes were made to sustain good fishing over time, decrease crowding, allow for fair distribution of fish, and encourage recreational angling. All other designated urban lakes of three or more acres will continue to be stocked at two week intervals at full stocking rates, while maintaining existing bag limits.

Park Signage

Attractive, specially designed signs are posted at all waters in the Urban Fishing Program. These distinctive signs and kiosks highlight the fishing license requirements and special bag limit regulations for Urban Lakes and Urban Ponds.

License Requirements

Special fishing regulations apply to these heavily stocked waters including reduced daily bag limits and some minimum size limits. If you are age 14 or over, you must buy a \$18.50 Class U Urban Fishing license (rates are the same whether a resident or non-resident). The Class U license covers all fish species and aquatic wildlife found in the designated Urban Fishing Program waters. Juveniles under the age of 14 do not need a license. The following licenses are also valid: Class D one-day fishing license; Class L super conservation fish license; Class N super conservation combination hunt and fish license; resident youth-group two-day fishing license; and Pioneer and disabled veteran complimentary licenses. Other Arizona fishing licenses including Class A, B, C, F, I or K are not needed nor valid.

Sources of More Information

- 2007 or 2008 Arizona Urban Fishing Program brochure. Available at Department offices, license dealers or on the Web at azgfd.gov.
- Urban Fishing Bulletin. Published every two weeks and posted on park bulletin boards. Also available at Department offices or on the Web at azgfd. gov.
- Go to "ONLINE SERVICES" on the Web at azgfd.gov to sign up for AZGFD eNews and receive copies of the Urban Fishing Bulletin, Fishing Reports and other information.

DESIGNATED URBAN FISHING WATER REGULATIONS	URBAN LAKES 3 ACRES OR MORE	URBAN PONDS LESS THAN 3 ACRES
Legal Fish	Daily and Possession Bag Limits	
Trout	4	2
Unlicensed persons under the age of 14 and blind residents	2	1
Catfish Any combination (including channel and flathead)	4	2
Bass minimum size 13 inches	2	1
Sunfishes Any combination (includes bluegill, redear sunfish, green sunfish and hybrid sunfish)	10	5
White amur (grass carp) minimum size 30 inches	1	1
All other species (including, but not limited to, crappie, yellow bass, carp and tilapia)	Unlimited	Unlimited

¹⁰ Arizona Game and Fish Department • azgfd.gov



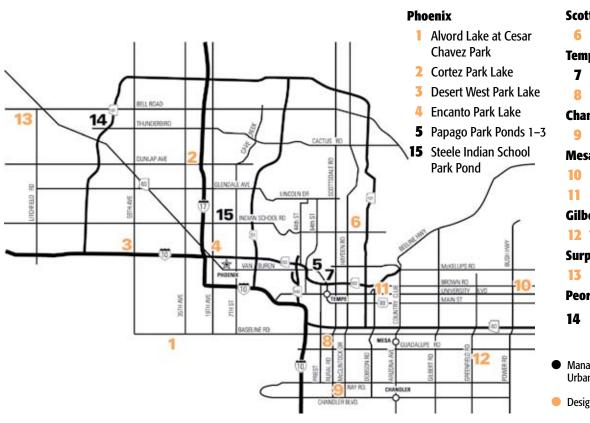
Tucson Area Designated Urban Fishing Program Lakes

- Silverbell Lake at Christopher Columbus Park
- 2 Kennedy Park Lake
- 3 Lakeside Lake at Chuck Ford-Lakeside Park
- 4 Sahuarita Park Lake

Payson Green Valley Park Urban Fishing Program Lakes



Phoenix Area Designated Urban Fishing Program Lakes



Scottsdale

6 Chaparral Park Lake

Tempe

- 7 Canal Park Pond
- 8 Kiwanis Park Lake

Chandler

9 Desert Breeze Park Lake

Mesa

- 10 Red Mountain Park Lake
- 1 Riverview Park Lake

Gilbert

12 Water Ranch Park Lake

Surprise

13 Surprise Park Lake

Peoria

- 14 Rio Vista Park Pond
- Managed under the Urban Pond Concept
- Designated Urban Fishing Lakes

White Mountains

Special Regulations include fishing seasons, bag and possession limits, size limits, legal methods, and waters and areas closed to fishing.

Notes:

- 1. *General Statewide Regulations* apply to all waters and fish species within the White Mountains area *except* as listed below.
- For each water listed, the possession limit is the same as the daily limit, unless a different possession limit is specified.
- Ackre Lake Catch-and-release only for trout. Trout must be immediately released unharmed; no trout may be kept; artificial fly and lure only.
- **Becker Lake** The limit is 2 trout; artificial fly and lure only; barbless hooks only.
- **Burro Creek** Catch-and-release only for trout. Trout must be immediately released unharmed; no trout may be kept; artificial fly and lure only.
- **Carnero Lake** The limit is 2 trout; artificial fly and lure only; barbless hooks only.
- **Coyote Creek** Catch-and-release only for trout. Trout must be immediately released unharmed; no trout may be kept; artificial fly and lure only; single barbless hooks only.
- **Hayground Creek** Catch-and-release only for trout. Trout must be immediately released unharmed; no trout may be kept; artificial fly and lure only. *(Temporarily closed to fishing).*
- **Home Creek** Catch-and-release only for trout. Trout must be immediately released unharmed; no trout may be kept; artificial fly and lure only; single barbless hooks only.
- **Lee Valley Lake** The limit is 2 trout (includes any combination of trout and grayling), minimum size 12 inches; artificial fly and lure only.
- Mamie Creek Catch-and-release only for trout. Trout must be immediately released unharmed; no trout may be kept; artificial fly and lure only; single barbless hooks only.
- **Nelson Reservoir** Unlimited rainbow and brown trout from Sept. 1 through March 31. Note: from April 1 through Aug. 31 the limit is 6 trout.
- Nutrioso Creek From its confluence with the Little Colorado River upstream to Highway 180 in the city of Nutrioso including Nelson Reservoir. Unlimited rainbow and brown trout from Sept. 1 through March 31. Note: from April 1 through Aug. 31 the limit is 6 trout.
- Silver Creek In Navajo County within the boundaries of the Arizona Game and Fish Commission-owned property, excluding the portion designated as state fish hatchery. Catch-and-release only for trout from Oct. 1 through March 31. Trout must be immediately released unharmed; no trout may be kept; artificial fly and lure only; barbless hooks only. Note: from April 1 through Sept. 30 bait and barbed hooks may also be used, and the limit is 6 trout.
- **Stinky Creek** Catch-and-release only for trout. Trout must be immediately released unharmed; no trout may be kept; artificial fly and lure only. (*Temporarily closed to fishing*).
- **Thompson Creek** Catch-and-release only for trout. Trout must be immediately released unharmed; no trout may be kept; artificial fly and lure only.

- West Fork of the Black River From the confluence of Hayground Creek upstream to the Fort Apache Indian Reservation including tributaries. Catch-and-release only for trout. Trout must be immediately released unharmed; no trout may be kept; artificial fly and lure only.
- **Wildcat Creek** Catch-and-release only for trout. Trout must be immediately released unharmed; no trout may be kept; artificial fly and lure only; single barbless hooks only.

Waters and Areas Closed to Fishing

- Bear Wallow Creek In Greenlee County, through Dec. 31, 2008.
- **Becker Lake** Posted portions are closed to all public entry from Dec. 15 through June 15.
- Conklin Creek In Greenlee County, through Dec. 31, 2009.
- **East Fork Little Colorado River, Upper** Upstream of Colter Dam in Apache County through Dec. 31, 2008.
- **Fish Creek** Includes tributaries Double Cienega and Corduroy creeks in Greenlee County, through Dec. 31, 2008, excludes Ackre Lake.
- Hayground Creek In Apache County, through Dec. 31, 2008.
- Lee Valley Creek Above Lee Valley Lake.
- Luna Lake Wildlife Area From April 1 through July 31.
- **Mineral Creek** In Apache County upstream of the Apache-Sitgreaves National Forests boundary.
- Raspberry Creek In Greenlee County.
- Region I headquarters in Pinetop Posted boundary.
- Snake Creek In Greenlee County, through Dec. 31, 2008.
- Soldier Creek In Apache County.
- South Fork Little Colorado River In Apache County from Jan. 1, 2008 through Dec. 31, 2008.
- State or federal hatcheries Posted boundaries.
- **Stinky Creek** In Apache County, from Jan. 1, 2008 through Dec. 31, 2008.
- West Fork of the Black River From the upper Apache trout barrier ¹/₄ mile below Forest Service Road 116, downstream to a point 100 yards below the lower Apache trout barrier in Apache County.

Live Baitfish Regulations

No live baitfish may be used or in possession on any waters in this fishing area in Navajo or Apache Counties, no exceptions. See page 26.

Watercraft and Motor Restrictions

The use of watercraft and motors may be restricted on some waters within this fishing area. Please refer to the list of restricted waters found on page 38.

Fishing Waters – White Mountains

20

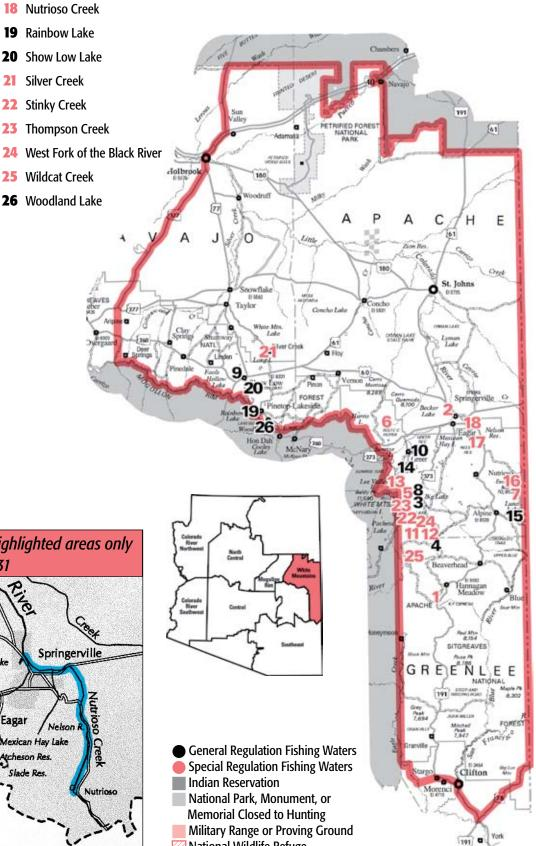
21

24

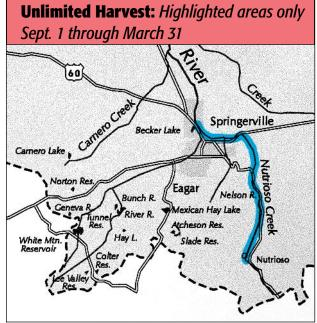
25

Ackre Lake

- Becker Lake 2
- **Big Lake** 3
- **Black River** 4
- **Burro Creek** 5
- 6 Carnero Lake
- 7 **Covote Creek**
- 8 Crescent Lake
- Fool Hollow Lake 9
- 10 Greer Lakes (Tunnel, Bunch and River)
- 11 Hayground Creek
- 12 Home Creek
- 13 Lee Valley Lake
- 14 Little Colorado River
- 15 Luna Lake
- Mamie Creek 16
- 17 Nelson Reservoir



National Wildlife Refuge



North Central

Special Regulations include fishing seasons, bag and possession limits, size limits, legal methods, and waters and areas closed to fishing.

Notes:

- 1. *General Statewide Regulations* apply to all waters and fish species within the North Central area *except* as listed below.
- For each water listed, the possession limit is the same as the daily limit, unless a different possession limit is specified.

Beaver Creek (Wet and Dry) Unlimited smallmouth and largemouth bass; unlimited channel and flathead catfish.

City Reservoir The limit is 4 trout; the limit is 2 bass 13 inch minimum size; the limit is 4 channel catfish; the limit is 5 sunfish.

Dead Horse State Park Lagoons The limit is 4 trout; the limit is 2 bass; the limit is 4 catfish; the limit is 10 sunfish.

East Verde River Unlimited smallmouth and largemouth bass; unlimited channel and flathead catfish.

Elk Tank Catch-and-release only for trout. Trout must be immediately released unharmed; no trout may be kept; artificial fly and lure only; single barbless hooks only.

Fain Lake The limit is 4 catfish in any combination.

Francis Short Pond The limit is 4 trout; the limit is 2 bass minimum size 13 inches; the limit is 4 catfish; the limit is 5 sunfish.

Granite Basin Lake The limit is 4 catfish in any combination.

J.D. Dam Lake Catch-and-release only for trout. Trout must be immediately released unharmed; no trout may be kept; artificial fly and lure only; single barbless hooks only.

Lake Mary, Lower The limit is 4 channel catfish.

Middle Tank Catch-and-release only for trout. Trout must be immediately released unharmed; no trout may be kept; artificial fly and lure only; single barbless hooks only.

Oak Creek

- Unlimited smallmouth and largemouth bass; unlimited channel and flathead catfish.
- Between Junipine Crossing and Call-of-the-Canyon Crossing spanning the confluence of Oak Creek, and West Fork Oak Creeks. Catch-andrelease only for trout. Trout must be immediately released unharmed; no trout may be kept; artificial fly and lure only; single barbless hooks only.

Perkins Tank Catch-and-release only for trout. Trout must be immediately released unharmed; no trout may be kept; artificial fly and lure only; single barbless hooks only.

Sante Fe Reservoir The limit is 4 channel catfish.

Stone Dam The limit is 2 bass minimum size 13 inches; the limit is 4 catfish.

Verde River and its tributaries *Downstream from Granite Creek to Horseshoe Dam* Unlimited smallmouth and largemouth bass; unlimited channel and flathead catfish.

West Clear Creek Unlimited smallmouth and largemouth bass; unlimited

channel and flathead catfish.

West Fork of Oak Creek Catch-and-release only for trout. Trout must be immediately released unharmed; no trout may be kept; artificial fly and lure only; single barbless hooks only.

Waters and Areas Closed to Fishing

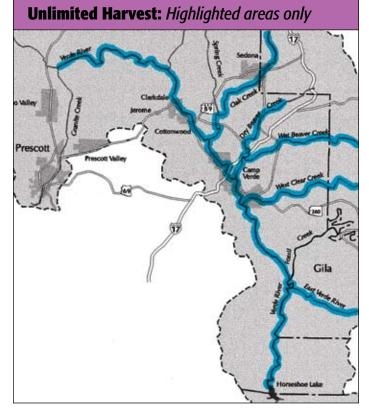
- Fossil Creek In Yavapai and Gila counties, through Dec. 31, 2008.
- Gap Creek between Honeymoon Cabin and its confluence with the Verde River.
- Lake Mary, Upper Posted area immediately above the dam.
- State or federal hatcheries Posted boundaries.

Live Baitfish Regulations

No live baitfish may be used or in possession on any waters in Coconino County, no exceptions. For waters in other counties within this fishing area, see page 26.

Watercraft and Motor Restrictions

The use of watercraft and motors may be restricted on some waters within this fishing area. Please refer to the list of restricted waters found on page 38.



Fishing Waters – North Central

1 Ashurst Lake

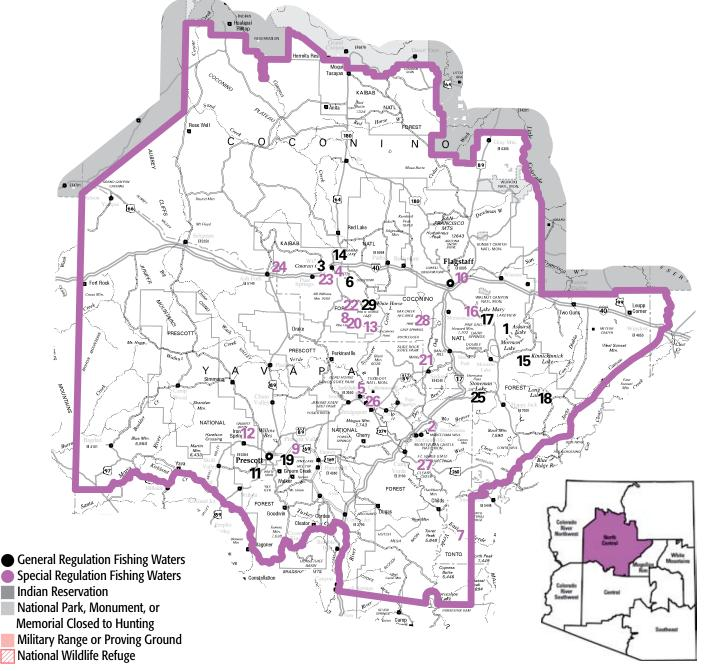
- 2 Beaver Creek, Wet and Dry
- 3 Cataract Lake
- 4 City Reservoir
- 5 Dead Horse State Park Lagoons
- 6 Dogtown Reservoir
- 7 East Verde River

- 8 Elk Tank
- 9 Fain Lake
- 10 Francis Short Pond
- 11 Goldwater Lake
- 12 Granite Basin Lake
- 13 J.D. Dam Lake
- 14 Kaibab Lake

15 Kinnikinick Lake

- 16 Lake Mary, Lower
- **17** Lake Mary, Upper
- 18 Long Lake
- **19** Lynx Lake
- 20 Middle Tank
- 21 Oak Creek
- 22 Perkins Tank
- 23 Santa Fe Reservoir

- 24 Stone Dam
- 25 Stoneman Lake
- 26 Verde River
- 27 West Clear Creek
- 28 West Fork of Oak Creek
- 29 White Horse Lake



Mogollon Rim

Special Regulations include fishing seasons, bag and possession limits, size limits, legal methods, and waters and areas closed to fishing.

Notes:

- 1. *General Statewide Regulations* apply to all waters and fish species within the Mogollon Rim area *except* as listed below.
- 2. For each water listed, the possession limit is the same as the daily limit, unless a different possession limit is specified.

All waters within the city park systems of Payson The limit is 4 trout; the limit is 4 catfish in any combination.

Blue Ridge Reservoir Unlimited rainbow and brown trout from Sept. 1 through March 31. Note: from April 1 through Aug. 31 the limit is 6 trout.

Canyon Creek

- From the creek source to the O.W. Bridge. The limit is 4 trout.
- From the O.W. Bridge to the Fort Apache Indian Reservation. Catchand-release only for trout; Trout must be immediately released unharmed; no trout may be kept; artificial fly and lure only.

Chevelon Creek In Coconino and Navajo counties downstream from Chevelon Crossing to the Little Colorado River. Unlimited rainbow and brown trout from Sept. 1 through March 31. Note: from April 1 through Aug. 31 the limit is 6 trout.

Chevelon Lake Trout between 10 and 14 inches may not be possessed; the limit is 6 trout; artificial fly and lure only. Trout taken from Chevelon Lake shall be killed and retained as part of the bag limit or immediately released.

East Clear Creek In Coconino and Navajo counties and its tributaries upstream from the confluence of East Clear Creek and Willow Creek including Blue Ridge and Knoll reservoirs. Unlimited rainbow and brown trout from Sept. 1 through March 31. Note: from April 1 through Aug. 31 the limit is 6 trout.

East Verde River Unlimited smallmouth and largemouth bass; unlimited channel and flathead catfish.

Green Valley Park Lakes (Town of Payson) See Designated Urban Fishing Lake Regulations, pages 10–11.

Knoll Lake Unlimited rainbow and brown trout from Sept. 1 through March 31. Note: from April 1 through Aug. 31 the limit is 6 trout.

Waters and Areas Closed to Fishing

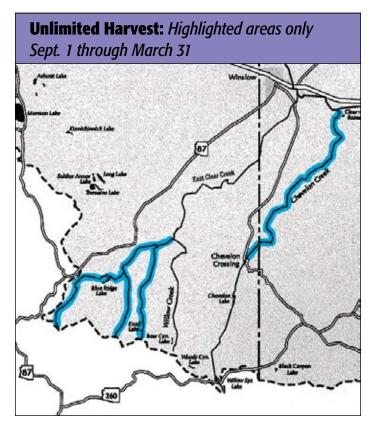
- State or federal hatcheries Posted boundaries.
- Dude Creek In Gila County.

Live Baitfish Regulations

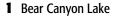
No live baitfish may be used or in possession on any waters in Navajo or Coconino Counties, no exceptions. For waters in other counties within this fishing area, see page 26.

Watercraft and Motor Restrictions

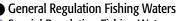
The use of watercraft and motors may be restricted on some waters within this fishing area. Please refer to the list of restricted waters found on page 38.



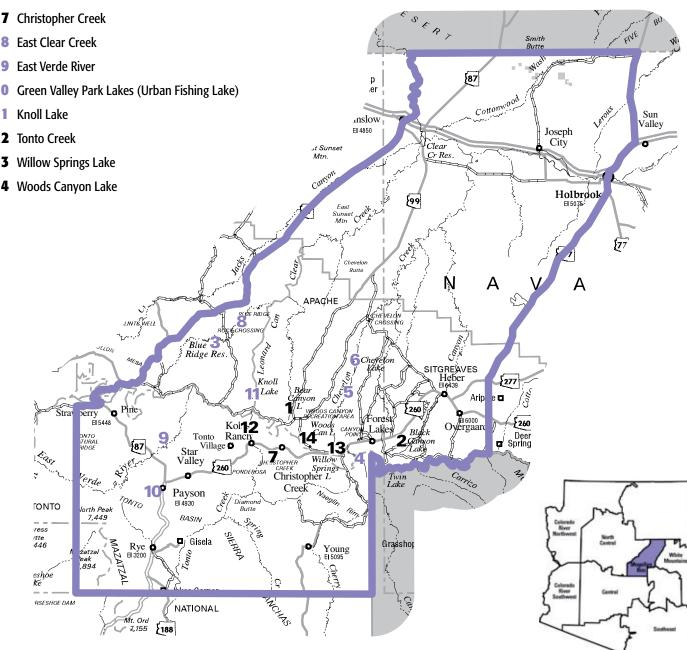
Fishing Waters – Mogollon Rim



- 2 Black Canyon Lake
- 3 **Blue Ridge Reservoir**
- 4 Canyon Creek
- **Chevelon Creek** 5
- Chevelon Lake 6
- 7 Christopher Creek
- 8
- 9
- 10
- 11
- 12
- 13
- 14 Woods Canyon Lake



- **Special Regulation Fishing Waters**
- Indian Reservation
- National Park, Monument, or
- Memorial Closed to Hunting
- Military Range or Proving Ground
- National Wildlife Refuge



Colorado River Northwest

Special Regulations include fishing seasons, bag and possession limits, size limits, legal methods, and waters and areas closed to fishing.

Notes:

- 1. *General Statewide Regulations* apply to all waters and fish species within the Colorado River Northwest area *except* as listed below.
- 2. For each water listed, the possession limit is the same as the daily limit, unless a different possession limit is specified.

Bright Angel Creek Unlimited trout; unlimited striped bass; unlimited catfish. Trout taken at Bright Angel Creek shall be killed and retained as part of the bag limit or immediately released.

Colorado River

- From Glen Canyon Dam to the beginning of the Paria riffle (Lees Ferry). Trout over 12 inches may not be possessed. The limit is 4 trout per day and 8 trout in possession; artificial fly and lure only; barbless hooks only. Trout taken from this portion of the Colorado River shall be killed and retained as part of the bag limit or immediately released.
- From the beginning of the Paria riffle to 21-Mile Rapids, including all tributaries within the Grand Canyon National Park. The limit is 6 trout per day and 8 trout in possession. Trout taken from this portion of the Colorado River shall be killed and retained as part of the bag limit or immediately released.
- From 21-Mile Rapids to Separation Canyon, including all tributaries within the Grand Canyon National Park. Unlimited trout; unlimited striped bass; unlimited catfish.
- *From Separation Canyon to Hoover Dam (including Lake Mead).* The limit is 5 trout; the limit is 20 striped bass; the limit is 15 crappie.
- From Hoover Dam to Davis Dam (including Lake Mohave). The limit is 10 trout; the limit is 20 for striped bass 20 inches in length or larger; unlimited for striped bass under 20 inches in length; striped bass may be taken by spear or spear gun from that portion of the lake between Hoover Dam and Cottonwood Landing.
- *From Davis Dam to the California-Nevada boundary.* The limit is 10 trout; the limit is 6 bass, minimum size 13 inches.
- *From the California-Nevada boundary to I-40 bridge*. The limit is 10 trout; the limit is 6 bass, minimum size 13 inches; the limit is 10 catfish in any combination; the limit is 25 crappie.

Lake Powell The limit is 20 for smallmouth bass and 5 for largemouth bass; unlimited for striped bass; the limit is 10 walleye; the limit is 10 crappie. Carp may be taken by spearfishing and bow and arrow during daylight hours. Striped bass may also be taken by spearfishing during daylight hours. **Lake Mead** The limit is 20 striped bass 20 inches in length or larger; unlimited for striped bass under 20 inches in length; striped bass may be taken by spear or spear gun; the limit is 15 crappie.

Lake Mohave The limit is 10 trout; the limit is 20 for striped bass 20 inches in length or larger; unlimited for striped bass under 20 inches in length; striped bass may be taken by spear or spear gun from that portion of the lake between Hoover Dam and Cottonwood Landing; the limit is 15 crappie.

Topock Marsh The limit is 6 bass, minimum size 13 inches; the limit is 25 crappie.

Virgin River Unlimited bass; unlimited catfish.

Waters and Areas Closed to Fishing

- Colorado River (those portions listed below)
 - Posted areas immediately below Glen Canyon Dam (Lake Powell).
 - One-half mile upstream and one-half mile downstream from its confluence with the Little Colorado River.
 - Posted areas immediately below Davis Dam (Lake Mohave).
- Lake Mead Posted portions and the area immediately above Hoover Dam.
- Little Colorado River That portion lying within the Grand Canyon National Park.
- · State or federal hatcheries Posted boundaries.

Live Baitfish Regulations

No live baitfish may be used or in possession on any waters in Coconino County, no exceptions. For waters in other counties within this fishing area, see page 26.

Watercraft and Motor Restrictions

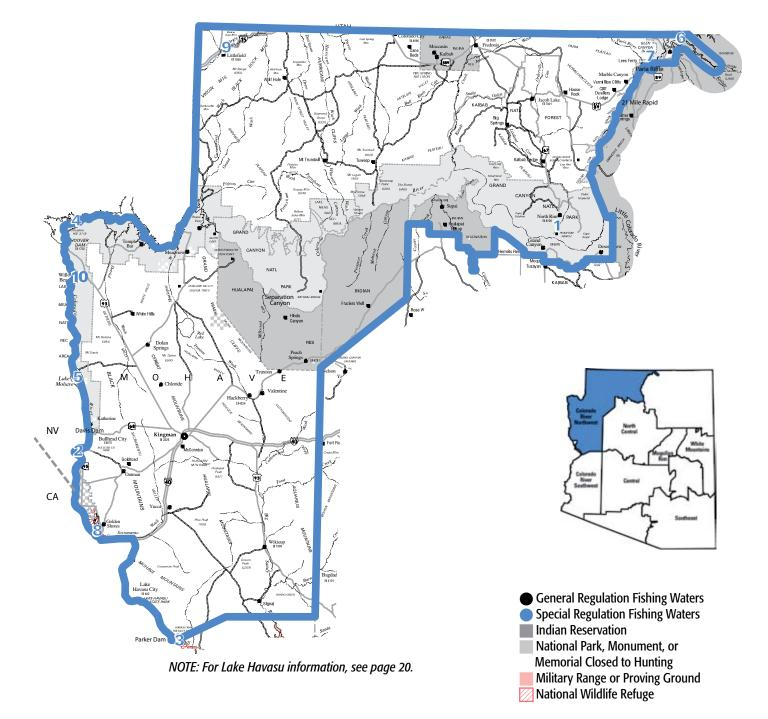
The use of watercraft and motors may be restricted on some waters within this fishing area. Please refer to the list of restricted waters found on page 38.

Note: Colorado River Special Use Stamps are required when fishing from a boat on waters that form mutual boundaries between Arizona and California or Nevada or when fishing from the shorelines of those states. A Utah Lake Powell Stamp (reciprocal permit) allows an Arizona resident licensee to fish the Utah portion of Lake Powell. An Arizona Lake Powell Stamp allows a Utah resident licensee to fish the Arizona portion of Lake Powell. See pages 4 and 6. (See also A.R.S. 17-342 and R12-4-312 on pages 47 and 49.)

Fishing Waters – Colorado River Northwest

- 1 Bright Angel Creek
- 2 Colorado River below Davis Dam
- **3** Lake Havasu (see page 20)
- 4 Lake Mead
- 5 Lake Mohave

- 6 Lake Powell
- 7 Lees Ferry on Colorado River
- 8 Topock Marsh
- 9 Virgin River
- 10 Willow Beach on Colorado River



Colorado River Southwest

Special Regulations include fishing seasons, bag and possession limits, size limits, legal methods, and waters and areas closed to fishing.

Notes:

- 1. *General Statewide Regulations* apply to all waters and fish species within the Colorado River Southwest area *except* as listed below.
- 2. For each water listed, the possession limit is the same as the daily limit, unless a different possession limit is specified.

Alamo Lake The limit is 6 bass in possession of which no more than 1 may be between 13 and 16 inches (protected slot limit). Snagging of carp and tilapia allowed in January, February, and December (see R12-4-313 D.1, page 50).

Colorado River

- From I-40 bridge to Parker Dam. The limit is 10 trout; the limit is 6 bass, minimum size 13 inches; the limit is 10 catfish in any combination; the limit is 25 crappie.
- *From Parker Dam to Morelos Dam.* The limit is 10 trout; the limit is 6 bass, minimum size 13 inches; the limit is 10 catfish in any combination; the limit is 25 crappie.
- From Morelos Dam to the Southern International Boundary. The limit is 10 catfish in any combination; the limit is 25 crappie.

Fortuna Pond The limit is 4 trout; the limit is 2 bass, minimum size 13 inches; the limit is 4 catfish in any combination; the limit is 10 sunfish.

Growler Pond The limit is 2 bass, minimum size 13 inches.

Lake Havasu The limit is 10 trout; the limit is 6 bass, minimum size 13 inches; the limit is 10 catfish any combination; the limit is 25 crappie. Snagging for carp, tilapia, and shad is allowed from Jan. 1 through March 31, and from Oct. 1 through Dec. 31.

Martinez Lake The limit is 10 trout; the limit is 6 bass, minimum size 13 inches; the limit is 10 catfish in any combination; the limit is 25 crappie.

Mittry Lake The limit is 6 bass, minimum size 13 inches; the limit is 25 crappie.

Quigley Pond The limit is 2 bass, minimum size 13 inches.

Redondo Lake The limit is 2 bass, minimum size 13 inches.

Wellton-Mohawk Irrigation and Drainage District Canal Sys-

tem Catch-and-release only for white amur. White amur must be immediately released unharmed; no white amur may be kept.

Yuma County Water Users' Association Canal System

Catch-and-release only for white amur. White amur must be immediately released unharmed; no white amur may be kept.

Yuma West Wetlands Pond The limit is 2 trout; the limit is 1 bass, minimum size 13 inches; the limit is 2 catfish; and the limit is 5 sunfish.

Waters and Areas Closed to Fishing

- Alamo Lake Posted area immediately above the dam.
- **Cibola Lake** From the first Monday in Sept. (Labor Day) through March 15.
- Lake Havasu Posted portions.
- Martinez Lake Posted portions from Oct. 1 through March 1.
- Mittry Lake Posted portion from Nov. 15 through Feb. 15.
- Spawning Pond Number 1 and Number 2 Located along the Salinity Canal north of Yuma. Posted.

Live Baitfish Regulations

See page 26 for details.

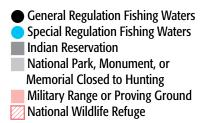
Watercraft and Motor Restrictions

The use of watercraft and motors may be restricted on some waters within this fishing area. Please refer to the list of restricted waters found on page 38.

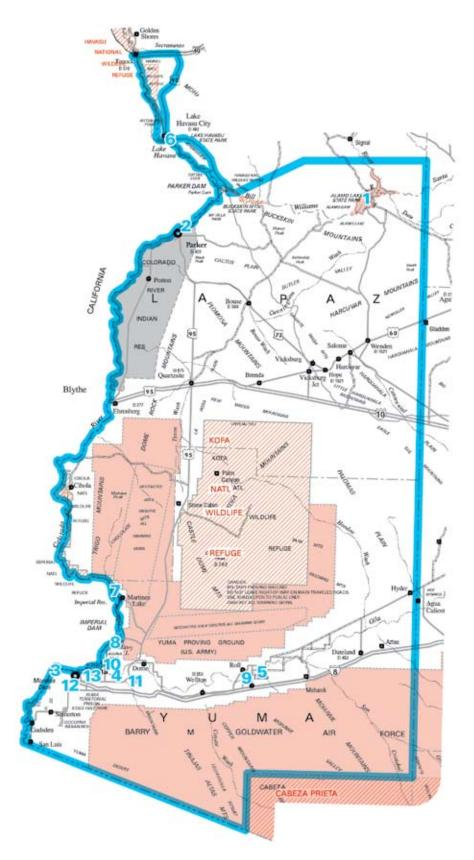
Note: Colorado River Special Use Stamps are required when fishing from a boat on waters that form mutual boundaries between Arizona and California or when fishing from the California shorelines of these waters. See pages 4 and 6. (See also A.R.S. 17-342 and R12-4-312 on pages 47 and 49.)

Fishing Waters – Colorado River Southwest

- 1 Alamo Lake
- 2 Colorado River Parker Strip
- **3** Colorado River Yuma area
- 4 Fortuna Pond
- 5 Growler Pond
- 6 Lake Havasu
- 7 Martinez Lake
- 8 Mittry Lake
- 9 Quigley Pond
- 10 Redondo Lake
- 11 Wellton-Mohawk Irrigation and Drainage District Canal System
- 12 Yuma County Water Users' Association Canal System
- 13 Yuma West Wetlands Pond







Central

Special Regulations include fishing seasons, bag and possession limits, size limits, legal methods, and waters and areas closed to fishing.

Notes:

- 1. *General Statewide Regulations* apply to all waters and fish species within the Central area *except* as listed below.
- For each water listed, the possession limit is the same as the daily limit, unless a different possession limit is specified.

All waters not in the Urban Fishing Program, but within the city park systems of Mesa, Phoenix, Scottsdale, Tempe, Glendale, Youngtown, Litchfield Park, Chandler, and Gilbert.

The limit is 4 trout; the limit is 4 catfish in any combination.

Designated Urban Fishing Program waters See designated urban fishing lake and pond regulations on page 10-11.

- Alvord Lake at Cesar Chavez Park (city of Phoenix)
- Canal Park Pond (city of Tempe)
- Chaparral Park Lake (city of Scottsdale)
- Cortez Park Lake (city of Phoenix)
- Desert Breeze Park Lake (city of Chandler)
- Desert West Park Lake (city of Phoenix)
- Encanto Park Lake (city of Phoenix)
- Kiwanis Park Lake (city of Tempe)
- Papago Park Ponds 1, 2 and 3 (city of Phoenix)
- Red Mountain Park Lake (city of Mesa)
- Rio Vista Park Pond (city of Peoria)
- Riverview Park Lake (city of Mesa)
- Steele Indian School Park Pond (city of Phoenix)
- Surprise Park Lake (city of Surprise)
- Water Ranch Park Lake (town of Gilbert)

Crystal Gardens Water Treatment Facility (city of Avondale, 17 lake complex) Catch-and-release only for all resident fish species. All fish must be immediately released unharmed; single barbless hooks only. *Note: Urban license not valid; the city of Avondale requests that anglers use artificial flies and lures, and not use any prepared baits with the exception of worms.*

Horseshoe Lake Unlimited smallmouth and largemouth bass; unlimited channel and flathead catfish.

Lake Pleasant Unlimited for striped bass.

Maricopa Lake (*city of Youngtown*) The limit is 4 trout; the limit is 4 bass, minimum size 13 inches; the limit is 4 catfish in any combination. *Note: Urban license not valid.*

Roosevelt Lake The limit is 6 bass; bass between 13 and 16 inches (protected slot limit) may not be possessed and must be immediately released unharmed.

Salt River From Roosevelt Diversion Dam upstream to the boundary junction of the San Carlos and Fort Apache Indian Reservations. Unlimited smallmouth and largemouth bass; unlimited channel and flathead catfish.

Salt River Project Canal System (135 miles of canals)

Catch-and-release only for white amur. White amur must be immediately released unharmed; no white amur may be kept.

Tempe Town Lake (*city of Tempe*) The limit is 4 trout (2 for unlicensed anglers under the age of 14); the limit is 4 bass, minimum size 13 inches; the limit is 4 catfish in any combination; and the limit is 10 sunfish in any combination. *Note: Urban license not valid.*

The Pond at Town Hall (town of Gilbert) Catch-and-release only for all resident fish species. All fish must be immediately released unharmed; artificial fly and lure only; barbless hooks only. *Note: Urban license not valid.*

Waters and Areas Closed to Fishing

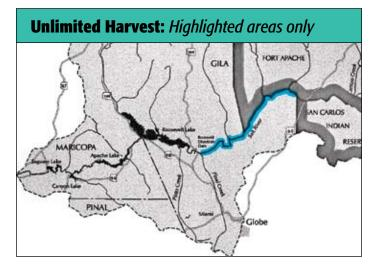
- Agua Fria River Posted areas immediately below Waddell Dam (Lake Pleasant)
- Apache Lake Posted areas immediately below Roosevelt Dam (Roosevelt Lake)
- **Canyon Lake** Posted areas immediately below Horse Mesa Dam (Apache Lake)
- **Powers Butte Wildlife Area** Posted portions closed to entry for the purpose of taking wildlife (including fish)
- **Roosevelt Lake** Posted portions of the Tonto Arm from Nov. 15 through Feb. 15
- Saguaro Lake Posted areas immediately below Mormon Flat Dam (Canyon Lake)

Live Baitfish Regulations

See page 26 for details.

Watercraft and Motor Restrictions

The use of watercraft and motors may be restricted on some waters within this fishing area. Please refer to the list of restricted waters found on page 38.



Fishing Waters – Central

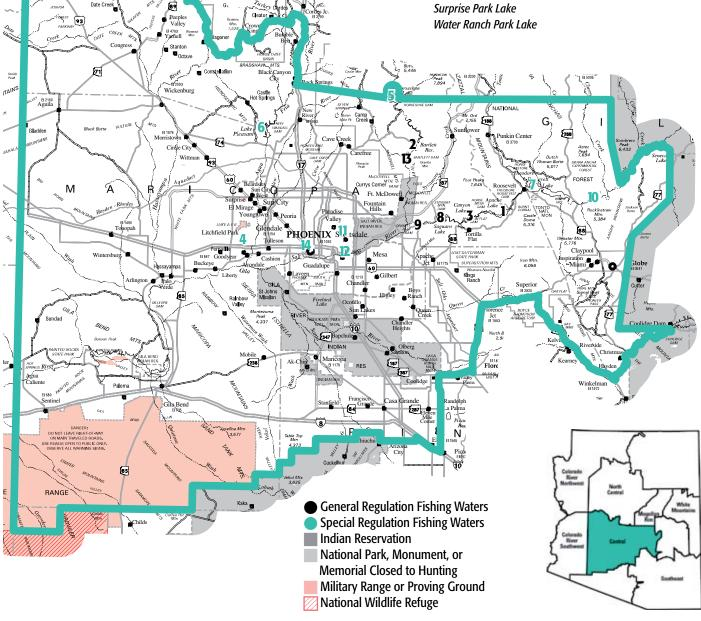
1 Apache Lake

- 2 Bartlett Lake
- 3 Canyon Lake
- 4 Crystal Gardens Water Treatment Facility
- 5 Horseshoe Lake
- 6 Lake Pleasant

- 7 Roosevelt Lake
- 8 Saguaro Lake
- 9 Salt River (lower)
- 10 Salt River (upper)
- 11 Salt River Project Canal System
- 12 Tempe Town Lake
- 13 Verde River

14 Phoenix Area Urban Fishing Lakes (Valid fishing license required. See page 10.):

Alvord Lake at Cesar Chavez Park Canal Park Pond Chaparral Park Lake Cortez Park Lake Desert Breeze Park Lake Desert West Park Lake Encanto Park Lake Kiwanis Park Lake Papago Park Ponds Red Mountain Park Lake Rio Vista Park Pond Riverview Park Lake Steele Indian School Park Pond



Southeast

Special Regulations include fishing seasons, bag and possession limits, size limits, legal methods, and waters and areas closed to fishing.

Notes:

- 1. *General Statewide Regulations* apply to all waters and fish species within the Southeast area *except* as listed below.
- 2. For each water listed, the possession limit is the same as the daily limit, unless a different possession limit is specified.

All waters, not in the Urban Fishing Program, but within the city park systems of Tucson The limit is 4 trout; the limit is 4 catfish in any combination.

Designated Urban Fishing Program waters See designated urban fishing lake and pond regulations on pages 10-11.

- Kennedy Park Lake (city of Tucson)
- Lakeside Lake at Chuck Ford-Lakeside Park (city of Tucson)
- Silverbell Lake at Christopher Columbus Park (city of Tucson)
- Sahuarita Lake (town of Sahuarita)

Arivaca Lake Catch-and-release only for largemouth bass. Bass must be immediately released unharmed.

Cluff Ponds 1 and 3 The limit is 4 catfish in any combination.

Dankworth Lake The limit is 4 catfish in any combination.

Kearny Lake The limit is 4 trout; the limit is 4 bass, minimum size 13 inches; the limit is 4 catfish in any combination; the limit is 1 white amur (grass carp), minimum size 30 inches.

Pena Blanca Lake The limit is 4 bass, minimum size 13 inches; the limit is 4 catfish in any combination.

Roper Lake The limit is 4 catfish in any combination.

Waters and Areas Closed to Fishing

- · Aravaipa Creek in Pinal and Graham Counties
- Bog Hole Wildlife Area Posted portions
- Cienega Creek Posted portions in Pima County
- Lower Sabino Canyon From the confluence of the East and West forks of Sabino Creek, downstream to the U.S. Forest Service boundary in Pima County
- O'Donnell Canyon in Santa Cruz County
- Sycamore Creek in Santa Cruz County
- West Turkey Creek in Cochise County

Live Baitfish Regulations

No live baitfish may be used or in possession on any waters in Pima or Cochise Counties, no exceptions. For waters in other counties within this fishing area, see page 26.

Watercraft and Motor Restrictions

The use of watercraft and motors may be restricted on some waters within this fishing area. Please refer to the list of restricted waters found on page 38.

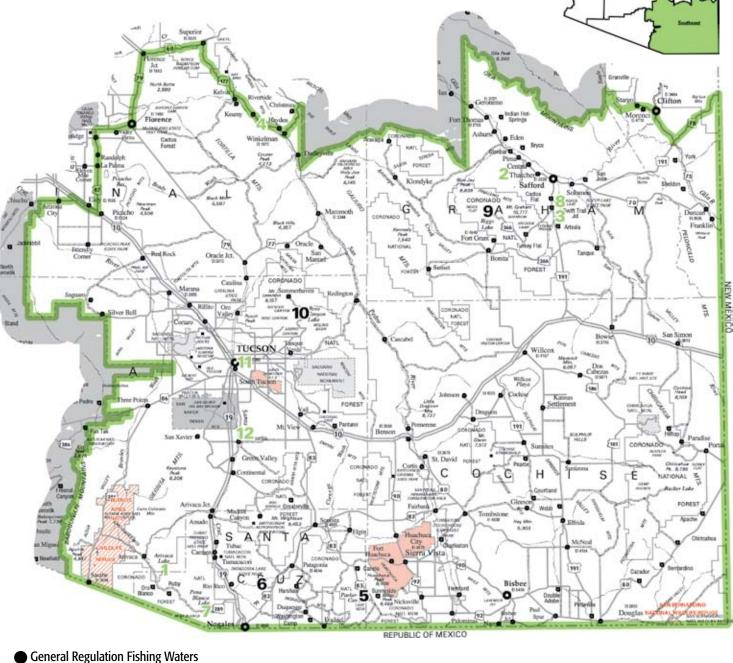
Fishing Waters – Southeast

1 Arivaca Lake

- 2 Cluff Ponds 1 and 3
- 3 Dankworth Lake
- 4 Kearny Lake
- 5 Parker Canyon Lake
- 6 Patagonia Lake
 7 Pena Blanca Lake
- 8 Roper Lake
- 9 Riggs Flat Lake10 Rose Canyon Lake
- **11** Tucson Urban Fishing Lakes (Valid fishing license required. See page 10.):

Kennedy Park Lake Lakeside Lake at Chuck Ford-Lakeside Park Silverbell Lake at Christopher Columbus Park

12 Sahuarita Lake (Urban Fishing Lake)



General Regulation Fishing Waters
 Special Regulation Fishing Waters
 Indian Reservation

National Park, Monument, or Memorial Closed to Hunting Military Range or Proving Ground National Wildlife Refuge

Live Baitfish Use Seasons – Commission Order 40: Fish

Legal Areas for Live Baitfish

Live baitfish may be obtained and used only in the legal areas identified below.

Legal baitfish can be obtained from bait dealers and from wild capture for personal use. For information on legal capture methods, possession, and transport of live baitfish, see R12-4-305, 313, and 316 on pages 48-50. Dispose of all unwanted baitfish by burying them on land far from the water.

No live baitfish may be used or possessed while on any waters in Coconino, Navajo, Apache, Pima and Cochise counties. All other counties have specific baitfish regulations by body of water or area. Waterdogs are *not* considered baitfish.

Threadfin shad

It is illegal

- To release live baitfish into any Arizona waters.
- To use or possess any restricted live baitfish while fishing waters prohibiting use of that baitfish.
- To keep or harm any game fish or aquatic wildlife incidentally taken while capturing bait with seines, dip nets, traps or cast nets.

Know Your Baitfish





Legal Areas Allowed

Fathead minnows, threadfin shad, red shiner and mosquitofish are permitted on all waters of the counties of La Paz, Maricopa, Mohave, Pinal and Yuma. No waters of any other counties are open *except*: 1) the mainstream portions of the Gila and Salt rivers, and that portion of the Verde River below the Tuzigoot Bridge,



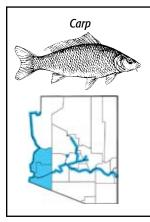
Mosquitofish

including impounded reservoirs, 2) Tonto Creek from Gisela downstream, 3) those portions of Apache, Roosevelt, Pleasant and Horseshoe Lakes lying outside of these counties, and 4) that portion of the San Francisco River in Greenlee County. **Notes:** 1, 2



Legal Areas Allowed

Golden shiner and goldfish are permitted on all waters of the counties of La Paz and Yuma. No waters of any other counties are open *except*: 1) Lake Mead, and 2) the Colorado River downstream from Hoover Dam to the Southern International Boundary with Mexico, including impounded reservoirs, and 3) Alamo Lake.



Legal Areas Allowed

Carp are permitted on all waters of the counties of La Paz and Yuma. No waters of any other counties are open *except:* 1) Lake Mead, 2) the Colorado River downstream from Hoover Dam to the Southern International Boundary with Mexico, including impounded reservoirs, 3) the Gila, Salt, and Verde rivers, including impounded reservoirs, 4) urban waters in Maricopa County, 5) Lake Pleasant, and 6) Alamo Lake. **Notes:** 1, 3

Notes:

 Live baitfish may not be transported to the Verde River upstream from Horseshoe Dam and the Salt River above the Roosevelt Diversion Dam in Gila County.

2. Threadfin shad are permitted for use at Patagonia Lake in Santa Cruz County.

Live baitfish species (sunfish, carp and tilapia) may be collected on site only. Fish may not be transported to or from these waters.



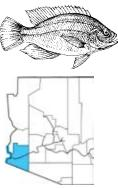
Sunfishes (includes bluegill, redear sunfish, green sunfish, and hybrid sunfish)



Legal Areas Allowed

Sunfishes are permitted on all waters of the counties of La Paz and Yuma. No waters of any other counties are open EXCEPT: 1) the Colorado River south of the Nevada-California boundary downstream to the Southern International Boundary with Mexico, including impounded reservoirs, 2) the Gila, Salt, and Verde rivers, including impounded reservoirs, 3) urban waters in Maricopa County, 4) Lake Pleasant, 5) Alamo Lake, and 6) Patagonia Lake. **Notes:** 1, 3





Legal Areas Allowed

Tilapia are permitted on all waters of Yuma County. No waters of any other counties are open *except:* 1) waters in La Paz County located west of Highway 95 and south of Interstate 10, and 2) the Colorado River from the Palo Verde Diversion Dam downstream to the Southern International Boundary with Mexico, including impounded reservoirs. **Note:** 3

Commission Order 41: Amphibians

Statewide as defined in A.R.S. 17-101, excluding wildlife areas not opened for hunting (R12-4-802). Open Areas do not include any area closed to hunting, fishing, or trapping under A.R.S. 17-303, 304, or Commission Rules R12-4-301, R12-4-801-803.

3. 11 3	1 .		
OPEN SEASON DATES	NOTES	OPEN AREAS	LEGAL AMPHIBIANS
A. Jan 1 – Dec 31, 2007 Jan 1 – Dec 31, 2008	(1,3,6, and 7)	Statewide, except areas closed in Note 6	All amphibians, except those named in Subsections B, C, D, E, F, G, and H
BAG AND POSSESSION LIM	IT: Ten (10) per year	or in possession of each species live or dead.	
B. Jan 1 – Dec 31, 2007 Jan 1 – Dec 31, 2008	(1,3,6, and 7)	Statewide, except areas closed in Note 6	Bufo cognatus (Great Plains toad), B. punctatus (red-spotted toad), Scaphiopus couchi (Couch's spadefoot), and Spea multiplicata (Mexican spadefoot)
BAG AND POSSESSION LIM	IT: Ten (10) per day	or in possession per species live or dead.	
C. Jan 1 – Dec 31, 2007 Jan 1 – Dec 31, 2008	(1,3,6, and 7)	Statewide, except areas closed in Note 6	Eleutherodactylus augusti (barking frog)
BAG AND POSSESSION LIM	IT: Two (2) per year	or in possession live or dead.	1
D. Jan 1 – Dec 31, 2007 Jan 1 – Dec 31, 2008	(1,3,5,6, and 7)	Statewide, except areas closed in Notes 5 and 6	Ambystoma tigrinum (waterdog or tiger salamander)
BAG AND POSSESSION LIM	IT: Unlimited live or	dead.	
E. Jan 1 – Dec 31, 2007 Jan 1 – Dec 31, 2008	(1,2,3, 6 and 7)	Statewide, including Havasu, Bill Williams River, Cibola, and Imperial National Wildlife Refuges (as permitted by refuge regulations; posted areas closed), except areas closed in Note 5	Rana catesbeiana (bullfrog)
BAG AND POSSESSION LIM	IT: Unlimited dead;		
F. Jan 1 – Dec 31, 2007 Jan 1 – Dec 31, 2008	(1,3,6, and 7)	Statewide, except areas closed in Note 6	All species in the genus Xenopus (clawed frogs) and Bufo marinus (giant toad)
BAG AND POSSESSION LIM	IT: Unlimited dead.		
G. Jan 1 – Dec 31, 2007 Jan 1 – Dec 31, 2008	(1,6, and 7)	That area east of the Colorado River; north of I-8; west of I-10 and I-17; and south of State Route 74, U.S. 60, and I-10; except that portion of the Hassayampa River between Wickenburg and Morristown and areas closed in Note 6	Rana berlandieri (Rio Grande leopard frog)
BAG AND POSSESSION LIM	IT: Unlimited dead.		

H. There is no open season on Rana tarahumarae (Tarahumara frog), Rana blairi (plains leopard frog), Rana chiricahuensis (Chiricahua leopard frog), Rana pipiens (northern leopard frog), Rana yavapaiensis (lowland leopard frog), Rana onca (relict leopard frog), and Rana subaquavocalis (Ramsey Canyon leopard frog); see Note 4.

Notes:

- A fishing or combination license is required for take of amphibians. Amphibians may be taken day or night per R12-4-313(E).
- The possession limit for live bullfrogs legally held prior to closure of live bag limits (January 1, 1996, in Mohave, La Paz, and Yuma counties, or January 1, 1988, in all other counties) is 12 per person.
- 3. The Fort Huachuca Military Reservation controls access to the taking of aquatic wildlife on its installation.
- 4. The possession limit for native species of leopard frogs legally held prior to January 1, 1993, and for barking frogs legally held prior to January 1, 2005, when season closures went into effect, is 10 per species per person.
- 5. No waterdogs or salamanders may be taken in that portion of Santa Cruz County lying east and south of State Highway 82 or that portion of Cochise County lying west of the San Pedro River and south of State Highway 82.
- 6. Amphibians may not be taken at any time (or during periods specified) within the following areas:
 - Posted boundaries of State or Federal hatcheries, except for Arizona Game and Fish Department sponsored fishing clinics.

- (2) Posted boundary of the Region I regional headquarters in Pinetop.
- (3) The Colorado River one-half mile upstream and one-half mile downstream from its confluence with the Little Colorado River.
- (4) That portion of the Little Colorado River lying within the Grand Canyon National Park.
- (5) Lee Valley Creek above Lee Valley Lake.
- (6) Gap Creek between Honeymoon Cabin and its confluence with the Verde River.
- (7) Mineral Creek in Apache County upstream of the Apache-Sitgreaves National Forest Boundary.
- (8) Posted areas immediately above the dams at Upper Lake Mary, Alamo Lake and Lake Mead.
- (9) Posted areas immediately below Davis, Hoover, Glen Canyon, Waddell (Lake Pleasant), Roosevelt, Horse Mesa and Mormon Flat dams.
- (10) Posted, Spawning Pond Number 1 and Spawning Pond Number 2 located along the Salinity Canal north of Yuma.
- (11) The Luna Lake Wildlife Area from April 1 through July 31.
 (12) Determined Alexandral
- (12) Posted portions of Alamo Lake.
- (13) Posted portions of the Tonto Arm of Roosevelt

Lake from January 1 through February 15 and from November 15 through December 31.

- (14) Posted portions of Mittry Lake from November 15 through February 15 annually.
- (15) Posted portions of Becker Lake are closed to all public entry from December 15 through June 15.
- (16) Posted portions of Lake Mead.
- (17) Posted portions of Powers Butte Wildlife Area are closed to entry for the purpose of taking wildlife.
- (18) Posted portions of Bog Hole Wildlife Area.
- (19) Posted portions of Lake Havasu.
- (20) Posted portions of Cienega Creek in Pima County.
- (21) Aravaipa Creek in Pinal and Graham counties.
- (22) Sycamore Creek in Santa Cruz County.
- (23) Cibola Lake from the first Monday in September (Labor Day) through March 15.
- (24) Posted portions of Martinez Lake from October 1 through March 1.
- (25) Posted in accordance with and pursuant to ARS 17-303 and 304.
- 7. The Grand Canyon-Parashant, Vermillion Cliffs, Sonoran Desert, Ironwood Forest, and Aqua Fria National Monuments are open to the take of wildlife.

Commission Order 42: Crustaceans and Mollusks

Statewide as defined in A.R.S. 17-101, excluding wildlife areas not opened for hunting (R12-4-802). Open areas do not include any area closed to hunting, fishing, or trapping under A.R.S. sections 17-303 and 17-304 or Commission Rules R12-3-301, R12-4-801, R12-4-802, and R12-4-803.

OPEN SEASON DATES	NOTES	OPEN AREAS	LEGAL CRUSTACEANS AND MOLLUSKS
A. Jan 1 - Dec 31, 2007 Jan 1 - Dec 31, 2008	1, 2, 3, 4, 5, 6	Statewide, except areas closed in Note 5 below.	All crustaceans and mollusks, except those named in Subsection B

BAG AND POSSESSION LIMIT: Unlimited dead, except that area in Note 3.

B. There is no open season on any species in the genus Oxyloma (ambersnails), the genus Pyrgulopsis (springsnails; see Note 2 as it applies to the Huachuca springsnail [P. thompsoni]), the genus Tryonia (springsnails), the San Xavier talussnail (Sonorella eremita), the Wet Canyon talussnail (Sonorella macrophallus), and the California floater (Anodonta californiensis).

Notes:

- By law, crustaceans and mollusks are considered aquatic wildlife and a fishing or combination license is required for take. Methods of take are prescribed at R12-4-313(E).
- 2. The Fort Huachuca Military Reservation controls access to the taking of aquatic wildlife on its installation.
- Crayfish may be possessed live or dead in that portion of La Paz County west of Highway 95 and south of Interstate 10; in Yuma County and on the Colorado River from Palo Verde Diversion Dam downstream to the southern international boundary with Mexico.
- Intentional transport of live or dead New Zealand mudsnails (Potamopyrgus antipodarum), zebra mussels (Dreissena polymorpha), and/or Quagga mussels (Dreissena bugensis) in Arizona is prohibited.
- 5. Crustaceans and mollusks may not be taken at any time within the following areas:
 - Posted boundaries of State or Federal hatcheries, except for Arizona Game and Fish Department sponsored fishing clinics.
 - (2) Posted boundary of the Region I regional headquarters in Pinetop.
 - (3) The Colorado River one-half mile upstream and one-half mile downstream from its confluence with

the Little Colorado River.

- (4) That portion of the Little Colorado River lying within the Grand Canyon National Park.
- (5) Lee Valley Creek above Lee Valley Reservoir.
- (6) Gap Creek between Honeymoon Cabin and its confluence with the Verde River.
- (7) Mineral Creek in Apache County upstream of the Apache-Sitgreaves National Forest Boundary.
- (8) Posted areas immediately above the dams at Upper Lake Mary, Alamo Lake and Lake Mead.
- (9) Posted areas immediately below Davis, Hoover, Glen Canyon, Waddell (Lake Pleasant), Roosevelt, Horse Mesa and Mormon Flat dams.
- (10) Posted, Spawning Pond Number 1 and Spawning Pond Number 2 located along the Salinity Canal north of Yuma.
- (11) Luna Lake Wildlife Area from April 1 through July 31.
- (12) Posted portions of Alamo Lake.
- (13) Posted portions of the Tonto Arm of Roosevelt Lake from January 1 through February 15 and from November 15 through December 31.

- (14) Posted portions of Mittry Lake from November 15 through February 15 annually.
- (15) Posted portions of Becker Lake are closed to all public entry from December 15 through June 15.
- (16) Posted portions of Lake Mead.
- (17) Posted portions of Powers Butte Wildlife Area are closed to entry for the purpose of taking wildlife.
- (18) Posted portions of Bog Hole Wildlife Area.
- (19) Posted portions of Lake Havasu.
- (20) Posted portions of Cienega Creek in Pima County.
- (21) Aravaipa Creek in Pinal and Graham counties.
- (22) Sycamore Creek in Santa Cruz County.
- (23) Cibola Lake from the first Monday in September (Labor Day) through March 15.
- (24) Posted portions of Martinez Lake from October 1 through March 1.
- (25) Posted in accordance with and pursuant to ARS 17-303 and 304.
- The Grand Canyon-Parashant, Vermillion Cliffs, Sonoran Desert, Ironwood Forest, and Aqua Fria National Monuments are open to the take of wildlife.

Commission Order 43: Reptiles (aquatic only)

CONSULT THE 2007 & 2008 ARIZONA REPTILE AND AMPHIBIAN REGULATIONS FOR A COMPLETE LISTING OF COMMISSION ORDER 43. Statewide as defined in A.R.S. 17-101, excluding wildlife areas not opened for hunting (R12-4-802). Open Areas do not include any area closed to hunting, fishing, or trapping under A.R.S. 17-303, 304, or Commission Rules R12-4-301, R12-4-801-803.

OPEN SEASON DATES	NOTES	OPEN AREAS	LEGAL REPTILES
D. Jan 1 – Dec 31, 2007 Jan 1 – Dec 31, 2008	(1, 7, 8, and 9)	Statewide, except areas closed in Note 8	Apalone spinifera (spiny softshell)

BAG AND POSSESSION LIMIT: Unlimited dead.

Notes:

- A hunting or combination license is required for take of reptiles other than softshell turtles. Reptiles may be taken day or night. See R12-4-304 for restrictions on the use of artificial light. By law, softshell turtles are considered aquatic wildlife and a fishing or combination license is required for take. Methods of take are prescribed at R12-4-313 (E).
- 7. The Fort Huachuca Military Reservation controls access to the taking of aquatic wildlife on its installation.
- 8. Turtles may not be taken at any time (or during periods specified) within the following areas:
 - Posted boundaries of State or Federal hatcheries, except for Arizona Game and Fish Department sponsored fishing clinics.
 - (2) Posted boundary of the Region I regional headquarters in Pinetop.
 - (3) The Colorado River one-half mile upstream and one-half mile downstream from its confluence with the Little Colorado River.
 - (4) That portion of the Little Colorado River lying within the Grand Canyon National Park.
 - (5) Lee Valley Creek above Lee Valley Lake.

- (6) Gap Creek between Honeymoon Cabin and its confluence with the Verde River.
- (7) Mineral Creek in Apache County upstream of the Apache-Sitgreaves National Forest Boundary.
- (8) Posted areas immediately above the dams at Upper Lake Mary, Alamo Lake and Lake Mead.
- (9) Posted areas immediately below Davis, Hoover, Glen Canyon, Waddell (Lake Pleasant), Roosevelt, Horse Mesa and Mormon Flat dams.
- (10) Posted, Spawning Pond Number 1 and Spawning Pond Number 2 located along the Salinity Canal north of Yuma.
- (11) The Luna Lake Wildlife Area from April 1 through July 31.
- (12) Posted portions of Alamo Lake.
- (13) Posted portions of the Tonto Arm of Roosevelt Lake from January 1 through February 15 and from November 15 through December 31.
- (14) Posted portions of Mittry Lake from November 15 through February 15 annually.
- (15) Posted portions of Becker Lake are closed to all public

entry from December 15 through June 15.

- (16) Posted portions of Lake Mead.
- (17) Posted portions of Powers Butte Wildlife Area are closed to entry for the purpose of taking wildlife.
- (18) Posted portions of Bog Hole Wildlife Area.
- (19) Posted portions of Lake Havasu.
- (20) Posted portions of Cienega Creek in Pima County.
- (21) Aravaipa Creek in Pinal and Graham counties.
- (22) Sycamore Creek in Santa Cruz County.
- (23) Cibola Lake from the first Monday in September (Labor Day) through March 15.
- (24) Posted portions of Martinez Lake from October 1 through March 1.
- (25) Posted in accordance with and pursuant to ARS 17-303 and 304.
- The Grand Canyon-Parashant, Vermillion Cliffs, Sonoran Desert, Ironwood Forest, and Aqua Fria National Monuments are open to the take of wildlife.

Arizona Fish Identification

Arizona is home to more than 85 species of fish. Knowing what fish species you are catching is not only fun, it is also important to correctly identify the fish you catch so you can abide by the daily bag limits, length limits and other regulations. Fish coloration, by itself, is not a good basis for identifying fish since it varies widely and there is considerable overlap between species. When in doubt about the identity or legal length, play it safe and return the fish to the water unharmed immediately. The following, by family, are fish species most commonly sought or encountered by anglers.

General Statewide Bag Limits Per Day

To determine daily bag and possession limits for each fish species, refer to page 9, Statewide Daily Bag and Possession limits. Bag limits may vary on some bodies of water, so be sure to also check out fishing waters listed under Special Regulations (pages 10-25) to find out if bag and size limits are different on the body of water you plan to fish.

Fish art by Mary Hirsch

Trout Family (includes all species of trout, brook trout, and grayling)

Rainbow Trout

Description: Olive to bluish on the back, silvery sides, a pink band on the sides from head to tail. Many small black spots on back, sides, adipose and dorsal fin. Distinct radiating rows of black spots on tail fin. Generally, no spots on pectoral, pelvic and anal fins. Length: 8 to 32 inches. Weight: up to 21 pounds.

Cutthroat Trout

Description: Body shape similar to rainbow trout. Back and sides are lightly spotted; Dorsal, adipose and tail fins are heavily spotted. Red or reddish-orange slash on throat. Length: 8 to 22 inches. Weight: up to 6 pounds.

Brook Trout

Description: Gray to olive-green on the back. Vermiculations or worm-like markings on the back and dorsal fin. Sides lighter in color with blue halos around pink or red spots. White edge on lower fins and lower tail. Length: 4 to 21 inches. Weight: up to 4 pounds.



Brown Trout

Description: Olive-brown with yellowish sides. Some orange or red spots on the sides, spots often encircled with light yellow or white Dark spots on back and sides. Tail fin usually unspotted or vaguely spotted. Adipose fin usually orange or reddish. Length: 6 to 29 inches. Weight: up to 22 pounds.





Apache Trout (native)

Description: Native to Arizona. Body color is yellowish-gold; tip of the head and back dark olive. Dorsal, anal and pelvic fins are white tipped. Yellow to gold cutthroat mark usually present under lower jaw. Dark, bold spots on dorsal and tail fin. Body spotting is sparse and may extend below lateral line. Two small black spots on either side of pupil, give appearance of black stripe through eye. Length: 6 to 24 inches. Weight: up to 6 pounds.



Grayling

Description: The dorsal fin is large, dark-gray, blotched with pale spots, with cross-rows of deep blue spots and edged with red or orange. The dorsal fin has 17 to 25 rays. The tail fin is forked. The body has scattered black spots on silver-gray, sometimes pink sides. Scales larger than for trout. Length: 10 to 16 inches. Weight: up to 1 pound.



Bass and Sunfish Family

Largemouth Bass

Description: Large mouth with upper jaw of adults extending beyond rear margin of eye. Dark olive-green on back, green sides shading to white belly. Dark horizontal band on each side. Deep notch in dorsal fin. Soft dorsal fin with 12 to 13 rays. Length: 10 to 28 inches. Weight: up to 16 pounds.



Smallmouth Bass

Description: Smallmouth bass most often are bronze to brownish green in color, with dark vertical bars on sides. In contrast to the largemouth bass, the upper jaw does not extend beyond rear margin of eye. Eye reddish in color. Shallow notch in dorsal fin. Soft dorsal fin has 13 to 15 rays. Length: 12 to 22 inches. Weight: up to 7 pounds.



Bluegill

Description: The bluegill has blue coloring on the chin, a solid black opercle flap, a small mouth and a dark spot at the rear of the dorsal fin. The body is very compressed or flat and has from five to nine dark vertical bars on the sides. Length: 4 to 13 inches. Weight: 3 ounces to over 3 pounds.



Redear Sunfish

Description: The "Red-ear" sunfish has a black opercle flap which is bordered with a reddish or orange color on the rear of the flap. Sides of head have olive-brown speckling. Body is compressed or flat with an olive-green cast, light speckling on sides. Pectoral fin long and pointed, usually extends far past eye when bent forward. Length: 6 to 14 inches. Weight: 3 oz. to over 3 pounds.



Green Sunfish

Description: Large mouth with blue-green striations on the cheeks. Opercle flap is black with reddish or orange border. Body olive-green in color, dark vertical bars on sides. Pectoral fin short and rounded. Caudal fin and lower fin margins are white or yellowish with dusky spots at rear of dorsal and anal fins. Length: 3 to 12 inches. Weight: 3 ounces to 1 pound 8 ounces.



Black Crappie

Description: Head and back heavily and irregularly spotted with black blotches on a silver-olive background; Tail, dorsal and anal fins are spotted. Seven or eight spines on dorsal fin. Body is compressed. Length: 6 to 12 inches. Weight: up to 4 pounds.



Temperate Bass Family

Striped Bass

Description: Body has six to nine black horizontal stripes on silvery-white sides. Dorsal fins are distinctly separate, unlike yellow bass, which are joined at the base. Pelvic fins in large adults, white with anal fin edged in white. Lower jaw protrudes beyond upper jaw. Generally two patches of teeth on tongue. 2nd anal spine distinctly shorter than the 3rd. Tail is slightly forked. Length: 10 to 56 inches. Weight: up to 67 pounds.



White Bass

Description: Body silver-white, 4 to 7 dark horizontal lines; Lines below lateral line often faint and broken. Dorsal fins are distinctly separate, unlike the yellow bass, which are joined at the base. 2nd anal spine distinctly shorter than the 3rd. Lower jaw protrudes beyond upper jaw; Generally a single patch of teeth at base of tongue. Length: 8 to 19 inches. Weight: 5 ounces to 5 pounds.

Yellow Bass

Description: Body has golden-yellow sides with 5 to 7 horizontal lines; Lines appear broken and offset about midway on the lower side. Dorsal fins are connected. 2nd anal spine is about as long as the 3rd anal spine. No patches of teeth on tongue. Length: 6 to 14 inches. Weight: 4 ounces to over 1 pound.





30 Arizona Game and Fish Department • azgfd.gov

Catfish Family

Channel Catfish

Description: Scattered black spots on a silver or gray colored back and sides with a white belly. Few spots on large adults. Smooth, scaleless skin. 8 barbels or "whiskers." Short base on small adipose fin. Deeply forked tail. Anal fin has 24 to 30 rays and is slightly rounded. Length: 10 to 39 inches. Weight: 12 ounces to over 35 pounds.

Flathead Catfish

Description: Back and sides mottled, dark-brown to yellow-brown; belly is yellowish-white. Head is broad and flat with small eyes. Large mouth, lower jaw projecting beyond the upper jaw. Adipose fin is large; Tail fin is flat or slightly notched. Length: 12 to 52 inches. Weight: 1 to 74 pounds.



Bullhead (black, yellow, brown)

Description: Body is yellow-olive to brown on back with yellowish sides, and yellow to white belly. Slight to no mottling. Chin barbels are always light in color, either white or pale yellow. Anal fin is moderately long with a straight profile; Tail fin is rounded. Length: 6 to 18 inches. Weight: 4 ounces to over 4 pounds.



Pike and Perch Family

Walleye

Description: Back is yellow-olive with a brassy cast. Sides brassy-yellow with dark mottling. Belly is white. Dark spot at rear of spiny dorsal fin. Anal fin and lower lobe of tail fin are white. Eyes are opaque-silver in color. Length: 12 to 29 inches. Weight: 10 oz. up to 16 pounds.



Northern Pike

Description: Back and sides, dusky olive-green with rows of light oval spots. Dorsal, anal and tail fin have round to oblong darkened spots. Dorsal fin located far back on an elongated body. Large canine-like teeth. Cheeks completely scaled, only upper half of the gill cover is scaled. Length: 12 to 47 inches. Weight: up to 29 pounds.



Yellow Perch

Description: Back olive-green; sides brassy-yellow with 6 to 9 dark vertical bars; Belly is white. Anal fin, pectoral and pelvic fins are amberorange tinted. Small teeth, not canine-like. Soft (rear) dorsal fin has 12 to 13 rays. Length: 4 to 12 inches. Weight: 3 to 16 ounces.



Minnow Family

Common Carp

Description: Back olive-yellow with yellowish gold sides. Scales on back and upper sides are dark-edged, with a dark spot at the base. The dorsal fin has 17 to 22 rays. One saw-toothed spine at front of long dorsal and anal fin. Two barbels at each corner of the mouth on the upper jaw. Large adults have reddish-orange anal and tail fin. Length: 10 to 43 inches. Weight: up to 42 pounds.



Roundtail Chub (native)

Description: Body is thick and streamlined, dark olive-gray above with silver sides. Mouth extends to front of eye. Dorsal fin and anal fin usually have 8 to 10 rays. Large forked tail fin. Breeding males develop red or orange coloration on lower half of cheek and bases of paired fins. Length: 8 to 18 inches. Weight: 4 ounces to over 3 pounds.

White Amur or grass carp

Similar to common carp only in general color (brassy yellow) and large scales. Notable differences include no barbels on bony mouth, no spine on a short dorsal fin or anal fin, more elongated body, less yellow in color, tail darker and more deeply forked. These fish are highly effective weed eaters and are stocked to control nuisance weeds and algae. Length: 12 to 46 inches. Weight: up to 47 pounds.



Other

Desert Sucker (native)

Description: Body sharply bi-colored, olivebrown above and deep-yellow below. Scales on upper half of body have dark spots forming faint dashed lines. Lower lip is about 3 times as thick as upper lip. Dorsal fin has 10 to 11 rays. Length: 8 to 31 inches. Weight: 4 ounces to over 4 pounds.

Buffalofish

Description: Heavy bodied fish. Back is gray to olive-bronze with green-copper reflections. Sides, black to olive-yellow; Belly, pale yellow to white. Head large and ovoid with a sharply oblique, terminal mouth. No barbels or spines. Length: 12 to 41 inches. Weight: up to 39 pounds.



Tilapia

Description: At least four distinct species of tilapia have been introduced into Arizona. Extensive hybridization often makes identification difficult. Similar in body shape to bluegill. Two-part lateral line with front portion higher on body than rear portion. Long, unbroken dorsal fin and anal fin with pointed ends. Length: 4 to 18 inches. Weight: 6 ounces to over 7 pounds.





Protected Native Fish:

See page 9 for a complete list of Commission designated protected fish. The four fish illustrated here are protected in Arizona. Should any of these be caught (most likely to occur in Colorado, Salt, Verde and Gila river systems), they must be immediately released unharmed.

Colorado River Pikeminnow

Description: Body is long and slender, graygreen back with silver sides. Scales, very small. Long, conical shaped head, flattened between the eyes; large, horizontal mouth. Dorsal fin originates behind origin of pelvic fins. Dorsal and anal fins almost always with nine rays. Tail fin, large and deeply forked. Length: 1 to 6 feet. Weight: 1 to 100 pounds.



Bonytail Chub

Description: Extremely rare. Federally listed as Endangered. Body highly streamlined, bluish, dusky color above, pale below. Head short, concave on top, arching smoothly into a subtle hump in adults. Dorsal fin rays almost always 10 or more; anal fin rays 9-11; very slender caudal peduncle. Length: up to 24 inches. Weight: over 2 pounds.



Razorback Sucker

Description: Back, olive to brown-black, sides brown or pinkish; belly, white to yellow. Adults have sharp-edged keel or "humpback." Mouth facing downward; lower lip widely separated into two lobes by a deep groove. 13-16 dorsal rays; 7 anal rays. Length: up to 36 inches. Weight: 1 to 13 pounds.



Humpback Chub

Description: Federally listed as Endangered. Body streamlined, dark olive-gray above, silver sides. Small head with snout overhanging mouth. High pronounced hump immediately behind head. This high-hump acts as a barrier to passing water forcing the body against the bottom where currents are slightly less, thus enabling these fish to move through rapids separating one eddying habitat from another. Deeply embedded scales. Slender caudal peduncle. Dorsal fin rays usually 9, anal fin rays 10 or more. Length: up to 18 inches. Weight: up to 2 pounds.



Where to Fish in Arizona

The following list of waters are only some of the more popular places where these fish can be found. Because water conditions change rapidly please contact Arizona Game and Fish when planning your fishing trip. For the latest fishing reports, visit the department's Web site at azgfd.gov, or call (602) 789-3701.

Bluegill (sunfish): Apache Lake, Roper Lake, Saguaro Lake, Lake Pleasant, Arivaca Lake, Lake Powell, Bartlett Lake, and designated Urban Fishing Program waters.

Carp: Lake Havasu, Lake Mohave, Lake Mead, Lake Powell, Roosevelt Lake, Bartlett Lake, Lake Pleasant, Saguaro Lake, Canyon Lake, and Apache Lake.

Channel Catfish: Colorado River below Parker Dam, Saguaro Lake, Roosevelt Lake, Alamo Lake, Upper Lake Mary, Bartlett Lake, Lake Powell, Fool Hollow Lake, Lake Havasu, Show Low Lake, Rainbow Lake, Verde River and designated Urban Fishing Program waters.

Crappie: Roosevelt Lake, Bartlett Lake, Lake Pleasant, and Alamo Lake.

Flathead Catfish: Colorado River at Yuma, Roosevelt Lake, Bartlett Lake, the Verde River at Camp Verde and below Horseshoe Lake, and the Gila River at Safford.

Grayling: Lee Valley Reservoir

Largemouth Bass: Alamo Lake, Bartlett Lake, Roosevelt Lake, Apache Lake, Canyon Lake, Saguaro Lake, Fool Hollow Lake, Rainbow Lake,

Lake Havasu, Lake Mead, Lake Powell, Lake Pleasant, Mittry Lake, and Tempe Town Lake.

Northern Pike: Upper Lake Mary, Parker Canyon, and Ashurst Lake.

Smallmouth Bass: Lake Powell, Roosevelt Lake, Apache Lake, Fool Hollow Lake, and Verde River.

Striped Bass: Lake Havasu, Lake Mohave, Lake Mead, Lake Pleasant, and Lake Powell.

Trout Waters: Ashurst Lake, Bear Canyon, Becker Lake, Big Lake, Black Canyon Lake, West and East Fork of the Black River, Blue Ridge Reservoir, Canyon Creek near Payson, Chevelon Canyon Lake, West Clear Creek near Camp Verde, Cresent Lake, J.D. Lake, Knoll Lake, Lee Valley Lake, Lees Ferry and the Colorado River in the Grand Canyon, Little Colorado River near Greer, Lake Mohave, Luna Lake, Lynx Lake, Nelson Reservoir, Oak Creek near Sedona, Parker Canyon Lake, River Reservoir, Salt River below Saguaro Lake, Show Low Lake, Tempe Town Lake, Tonto Creek near Payson, Verde River at Camp Verde, Woods Canyon Lake, White Horse Lake, Willow Springs Lake, and designated Urban Fishing Program waters.

Walleye: Canyon Lake, Apache Lake, Show Low Lake, Upper Lake Mary, Fool Hollow Lake, Lake Powell and Saguaro Lake.

White Bass: Lake Pleasant.

Yellow Bass: Saguaro Lake, Canyon Lake, Apache Lake, Tempe Town Lake, and Upper Lake Mary.

If you observe a fishing violation, please call

Operation Game Thief

Call toll free 24 hours a day

1-800-352-0700

To report Fishing or other wildlife violations including unlawful:

- Take or possession
- Over limits of fish
- Fishing without a license
- Methods-including netting, explosive devices, electrical stunning devices
- Fishing with bait in artificial fly and lure only areas
- Commercialization-selling fish

Callers will remain confidential upon request. Rewards from \$50 to \$10,000 may be offered in some cases. Rewards are paid immediately upon arrest of the violator.

Poachers are Thieves

Simply defined, Poaching is any illegal taking of fish, game or nongame wildlife. Poachers steal from you, the honest law-abiding anglers. Their illegal activities affects all citizens of the State of Arizona.

Arizona State Fish Records

As reported to and verified by the Arizona Game and Fish Department. Updated Oct. 19, 2006.

INLAND WATERS -- HOOK AND LINE

Species Name	Size	Location	Angler	Date
Bass, Largemouth	16 lb. 7.68 oz 28.0 in.	Canyon Lake	Randall E. White, Mesa	4/22/97
Bass, Rock	0 lb. 12.96 oz. 10.25 in.	Upper Verde River	Eric Woolsey, Cottonwood	4/6/06
Bass, Smallmouth	7 lb. 0.96 oz. 22.75 in.	Roosevelt Lake	Dennis K. Barnhill, Mesa	3/18/88
Bass, Striped	23 lb. 8.32 oz. 39.25 in.	Alamo Lake	David Jackson, Phoenix	5/3/97
Bass, White	4 lb. 11.7 oz. 19.5 in.	Lake Pleasant	David Amburgey, Peoria	4/72
Bass, Yellow	1 lb. 15.8 oz. 11.25 in.	Upper Lake Mary	Glenn D. Davis III, Flagstaff	5/19/95
Bluegill	3 lb. 15.68 oz. 15.75 in.	Goldwater Lake	Christopher Ray Mapes, Prescott Valley	5/2/04
Buffalo, Bigmouth	36 lb. 6.0 oz. 38.5 in.	Roosevelt Lake	Leon Stewart, Payson	3/14/95
Buffalo, Black	35 lb. 6.72 oz. 40.5 in.	Canyon Lake	David Hoenshell, Mesa	5/24/95
Bullhead, Black	2 lb. 6.1 oz. 16.5 in.	Parker Canyon Lake	Mikki St. George, Sierra Vista	9/9/02
Bullhead, Yellow ³	4 lb. 8.1 oz. 17.75 in.	Mormon Lake	Patricia Simmon, Phoenix	7/15/89
Carp	37 lb. 0.0 oz. 40.0 in.	Bartlett Lake	Jonathan Gardner, Phoenix	8/8/87
Catfish, Channel	32 lb. 4.0 oz. 38.75 in.	Parker Canyon Lake	Chuck Berndt, Sierra Vista	4/24/87
Catfish, Flathead	71 lb. 10.24 oz., 53 in.	San Carlos Lake	Adrian Manzanedo, Florence	01/05/03
Crappie, Black	4 lb. 10.0 ozin.	San Carlos Lake	John Shadrick, Mammoth	1959
Crappie, White	3 lb. 5.28 oz. 16.75 in.	Lake Pleasant	Robert Schnell, Glendale	2/22/82
Grayling, Arctic	1 lb. 9.76 oz. 14.65 in.	Lee Valley Lake	Glenn D. Davis III, Flagstaff	7/10/95
Mullet	5 lb. 2.24 oz. 23.75 in.	Fortuna Pond	Robert Bayles, Yuma	4/24/04
Northern Pike	32 lb. 5.6 oz. 49 in.	Ashurst Lake	Ronald Needs, Flagstaff	11/5/04
Roundtail Chub	3 lb. 14.9 oz. 18.5 in.	Lower Salt River	Richard L. Walton, Chandler	3/3/84
Sucker, Desert ³	2 lb. 10.75 oz. 18.0 in.	Verde River	Edith Toney, Mesa	9/20/92
Sucker, Sonora	5 lb. 6.4 oz. 20.25. in.	Canal Park Lake	Jay Nochta, Phoenix	12/1/96
Sunfish, Green	1 lb. 9 oz. 11.0 in.	Parker Canyon Lake	Paul Bennett, Sierra Vista	7/27/96
Sunfish, Hybrid ²	2 lb. 2.22 oz. 12.5 in.	Patagonia Lake	Mikey Alan Porter, Tucson	6/5/98
Sunfish, Redear	3 lb. 9.0 oz. 14.5 in.	Goldwater Lake, Prescott	Jay Adkins, Prescott	8/12/93
Tilapia	7 lb. 8.8 oz. 20.0 in.	Saguaro Lake	Tim Alan Schoenecker, Gilbert	3/31/02
Trout, Apache ³	5 lb. 15.5 oz. 24.0 in.	Hurricane Lake ⁴	Lyle Hemphill, Lakeside	6/10/93
Trout, Brook	4 lb. 15.2 oz. 20.5 in.	Sunrise Lake 4	Marshall Gregg, Whiteriver	10/20/95
Trout, Brown	22 lb. 14.5 oz. 36.0 in.	Reservation Lake ⁴	Bryce Sisson, Prescott	8/6/99
Trout, Cutthroat	6 lb. 5.0 oz. 22.3 in.	Luna Lake	Eric James Walter, Tucson	10/76
Trout, Rainbow	15 lb. 9.12 oz. 32.5 in.		· · · · · · · · · · · · · · · · · · ·	9/29/06
Walleye	16 lb. 1.76 oz. 31 in.	Willow Springs Lake Show Low Lake	Harold Wright, Sun City Gregg Munck, Show Low	11/18/02
White Amur (Trip.)	47 lb. 1.6 oz. 46.5 in.	Encanto Park Lake	Kevin A. Baylor Jr., Phoenix	
Yellow Perch	1 lb. 10.0 oz. 13.5 in.	Stoneman Lake	Art Ellico, Kingman	7/12/02 3/21/84
			Art Linco, Kingman	3/21/04
INLAND WAIERS	- CATCH-AND-RELEAS	<u>E '</u>		1
Species Name	Size	Location	Angler	Date
Bass, Largemouth	28 in.	Lake Pleasant	Bill Wilson, Glendale	3/12/05
Bass, Smallmouth	23 in.	Roosevelt Lake	Ginger Wright, Tonto Basin	6/18/06
Bass, Striped	25 in.	Lake Pleasant	Andy Puckett, Sahuarita	5/1/05
Bass, White	18 in.	Lake Pleasant	Bradley Garraway, Phoenix	3/24/05
Bass, Yellow	12 in.	Canyon Lake	Jonathan Vickers, Mesa	7/30/05
Bluegill	10 in.	Lake Pleasant	Mark Moore, Glendale	01/31/06
Buffalo, Black	41 in.	Apache Lake	Bill Groseclose, Apache Junction	4/23/03
Carp	37 in.	McKellops Lake	Mack Hollen Jr., Phoenix	5/6/06
Catfish, Channel	30 in.	Saguaro Lake	Ronald Nuss Jr., Mesa	4/29/03
Catfish, Flathead	53 in.	Roosevelt Lake	Andrew Srejic, Avondale	9/23/06
Crappie, Black	13 in.	San Carlos Lake	Mary Moore, Glendale	2/15/05
Crappie, White	13 in.	Lake Pleasant	Mary Moore, Glendale	01/31/06
Northern Pike	18 in.	Lower Lake Mary	Robert Followwill, Phoenix	5/6/06
Sunfish, Hybrid	10 in.	Papago Ponds #2	Mack Hollen Jr., Phoenix	6/19/04
Sunfish, Redear	11 in.	Papago Ponds #2	Warren Hollen, Phoenix	7/3/04
		·		-,-,
Tilapia	17 in.	ASU Research Park	Stan Gross, Chandler	10/8/03

Trout, Brook	12 in.	Big Lake	Peggy Senn, Mesa	7/8/05
Trout, Cutthroat	13 in.	Big Lake	Jeff Senn, Mesa	7/9/05
Trout, Rainbow	22 in.	Silver Creek	Jeff Senn, Mesa	3/5/06
Walleye	33 in.	Fool Hollow Lake	Gregg Munck, Show Low	6/27/04
White Amur	41 in.	ASU Research Park	Stuart Black, Phoenix	9/16/04
INLAND WATERS – N	ION-HOOK AND LIN	IE		
Species Name	Size	Location	Angler	Date
Buffalo, Bigmouth (archery)	39 lb. 8.0 oz. 41.5 in.	Saguaro Lake	Michael T. Young, Mesa	3/28/90
Buffalo, Black (archery)	47 lb. 2.56 oz. 45 in.	Apache Lake	Bryan Darnell, Dewey	3/19/05
Buffalo, Smallmouth (archery)	38 lb. 8.0 oz. 36.0 in.	Canyon Lake	David Heater, Chandler	6/10/97
Carp (archery)	35 lb. 3.2 oz. 36.5 in.,	Saguaro Lake	Ronald Nuss Jr., Gilbert	5/9/06
Mullet (archery)	9 lb. 1.6 oz. 27.25 in.,	Salinity Canal	Daniel S. Day, Yuma	5/2/04
Sonora Sucker (archery)	4 lb. 15.52 oz. 23.5 in.	Lower Salt River	Ronald Nuss, Jr., Mesa	4/28/97
Tilapia (archery)	7 lb. 15 oz. 20.25 in.,	Saguaro Lake	Michael T. Young, Mesa	4/26/04
COLORADO RIVER W	ATERS – HOOK ANI	D LINE		
Species	Size	Location	Angler	Date
Bass, Largemouth	16 lb. 14.0 oz. 28.25 in.	Colorado River, Yuma	Dale Uden, Yuma	3/8/96
Bass, Smallmouth	5 lb. 2.72 oz. 21.5 in.	Colorado River, Parker	Gene Albers, Fontana, CA	2/8/97
Bass, Striped	67 lb. 1.0 oz. 47.5 in.	Colorado River, Willow Beach	Jeff Smith, Henderson, NV	8/15/97
Bass, White	5 lb. 5.0 oz. 19.6 in.	Imperial Reservoir	Norman Mize, Chula Vista, CA	3/72
Bluegill	2 lb. 11.5 oz. 11.75 in.	Bradley Bay, Lake Mead	Ben Mellott, Kingman	5/27/89
Bullhead, Yellow	2 lb. 8.8 oz. 15.5 in.	Colo. R. near Bullhead City	Douglas R. Pinotti, Mesa	3/24/86
Carp	42 lb. 0.0 oz. 43.0 in.	Lake Havasu	Gary Ramsfield, L. Havasu City	3/79
Catfish, Channel	35 lb. 4.0 oz. 38.0 in.	Topock Marsh	Wando L. Tull, Barstow, CA	1952
Catfish, Flathead	74 lb. 0.0 oz. 51.5 in.	CO River - Laguna Dam	Walter Wilson, Bard, CA	5/11/98
Crappie, Black	2 lb. 12.0 oz 16.0 in.	Havasu Springs, Lake Havasu	Julie Grammer, Makanda, IL	3/11/96
Mullet	9 lb. 8.0 oz. 25.5 in.	Colo. River/Gila R. confluence	Buddy E. Fike, Glendale	3/76
Pacific Tenpounder	12.6 oz. 15.75 in.	Near Pilot Knob	Charles Reel, Jr., Yuma	6/13/81
Sucker, Razorback ^{2, 5}	9 lb. 13.0 oz. 29.0 in.	Co. River, Lake Havasu	Freeman Summers, Lk Havasu City	1/23/78
Sunfish, Green	1 lb. 5.28 oz. 11.5 in.	Lake Havasu	Jose Orozco, Poston	7/16/97
Sunfish, Hybrid	3 lb. 1.28 oz. 16.0 in.	Colorado River, Parker	Rob Woodford, Bullhead City	10/12/00
Sunfish, Redear	3 lb. 9.6 oz. 16 in.	Lake Havasu	Kyle R. Thomas, Lake Havasu City	5/23/05
Tilapia	6 lb. 2.72 oz. 19 in.	Colorado River, Parker	A. Clark Wellard, Pocatello, ID	1/27/06
Trout, Brook	5 lb. 4.0 oz. 19.0 in.	Lee's Ferry	Moe Beck, Glendale	3/6/82
Trout, Brown	17 lb. 0.0 oz. 32.0 in.	Last Chance Bay, Lake Powell	Chuck Holland, Phoenix	5/1/71
Trout, Cutthroat	9 lb. 8.0 oz. 30.5 in.	South of Davis Dam	Jeff Vincent, Mohave Mesa	8/79
Trout, Rainbow	21 lb. 5.5 ozin.	Willow Beach	John Reid, Las Vegas, NV	9/66
Walleye	8 lb. 1.0 oz. 29.0 in.	Lake Powell	Bud Clifford, Phoenix	5/77
Warmouth	12.0 oz. 10.0 in.	Senator Lake	Patrick Ferguson, Yuma	3/74
COLORADO RIVER W	ATERS — CATCH-AN	D-RELEASE ¹		
Species	Size	Location	Angler	Date
Bass, Largemouth	28 in.	Lower Colorado River	David Percell, Bullhead City	2/17/04
Bass, Smallmouth	22 in.	Lake Havasu	Jeffrey Dean, Lake Havasu City	2/12/05
Bass, Striped	31 in.	Lake Powell	Bradley Garraway, Phoenix	3/29/05
COLORADO RIVER W	ATERS – NON-HOO	K AND LINE		
Species	Size	Location	Angler	Date
Carp (archery)	23 lb. 4.0 oz. 37.5 in.	Colorado River, (Imperial Dam)	Gil Blum, Wittmann	2/4/95
Mullet (archery)	3 lb. 13.0 oz. 21.0 in.	Colorado River, Yuma	Dell Owens, Phoenix	5/19/91
Nullet (archery)				

Notes

Records are based upon weight recorded on statecertified (legal for trade) scales and two witnesses to the weighing. Record fish must be available for inspection by department personnel. New record fish must outweigh the standing record for the species by at least one full ounce. Fish taken from private waters that are closed to public access are not eligible for record status.

- 1. Based on length only and rounded down to nearest inch. New entries must exceed existing entry by at least 1 inch.
- 2. Larger than current all-tackle world record

listed by the International Game Fish Assn. and the National Fresh Water Fishing Hall of Fame.

- 3. World record for all tackle as verified by the National Fresh Water Fishing Hall of Fame.
- 4. Fort Apache Indian Reservation.
- 5. Species now protected, may not be taken.

Arizona Fish Entry Form (Use this form or a copy for all Arizona State Records, Statewide or Urban Fish-of-the-Year, or Catch-and-Release entries.)

Angler's Name:			
Address:	(check applicable box) Kept Catch and Release		
	State Record Statewide Fish-of-the-Year		
Phone:	Urban Fish-of-the-Year		
Species:and/or	Requirements For Reporting		
Date Caught:	Rule #1 Fish must be weighed on a certified fair trade scale in pounds.		
Certified Weight (Rule #1)lbs (for example, 3.18 lbs)	Scale location, register number and expiration date of scale certification must be recorded on entry form. Fish should be		
Total Length (Rule #2) inches	weighed whole and ungutted. The Department reserves the right to cut open any fish after weighing. (Rule #1 not required		
Location of Catch (Rule #3):	for catch-and-release entries).		
Type of Lure or Bait	Rule #2 Length of the fish must be measured by a straight line from the tip of the snout to the tip of the compressed tail in inches.		
Species Identified By (Rule #4):	Rule #3 Fish must be caught in Arizona waters including the Colorado		
Fishing License Number: Verified by (Rule #5):	River where it borders Mexico, California and Nevada, and all of Lake Powell. Fish must be taken during the legal open		
Scale Location:	season and by the legal method of take for the water where		
Registered Scale Number:	taken. Any illegal act associated with taking or handling of the fish will disqualify the record.		
Expiration Date or Certification Date:	Rule #4 Identification of species must be verified by a member of the		
Witnesses to Weight (except catch-and-release entries):	Arizona Game and Fish Department. A photograph of the fish is required for the record file and for identification purposes.		
We, the undersigned, witnessed the weighing of the fish described above and attest to	Rule #5 Angler must provide Arizona Fishing License number. Inspec-		
the weight and length as listed (Rule #1, 2, 6).	tion of valid fishing license must be verified by a member of the Arizona Game and Fish Department. For catch-and-release		
Printed Name:	entries, a photo copy of the current, valid license is required.		
Signature:	Rule #6 If the weights and measurements are not witnessed by the Department personnel, two witnesses must be present at the		
Address:	time the fish is weighed and measured (except catch-and-re-		
Phone:	lease entries). Rule #7 The Arizona Game and Fish Department reserves the right to		
Printed Name:	further check identification and/or verification of witnesses and		
Signature:	to refuse an application that is questionable. Rule #8 Fish taken from private waters that are closed to public access		
Address:	are not eligible for Record or Fish-of-the-Year.		
Phone:	Rule #9 In the event of any dispute regarding the authenticity of the fish record application, the fish must be made available for inspection by Arizona Game and Fish Department personnel. The determination made by Department personnel shall be conclusive.		

Catch-and-Release Record Program

The *Catch-and-Release State Record Program* requires only an accurate, total-length measurement (no weight) and a photograph. This record program is designed to minimize fish stress and maximize fish survival for those who wish to return fish to the water. It is based on the principle that the less you restrain and handle a fish after capture (live well transport, weight handling, re-release, etc.) the greater the likelihood of survival. Here is a highlight of the rules:

- Catch-and-Release state record fish are recognized by length in inches only (longest measurement from the snout or nose to the tip of the compressed tail).
- · Total length of the fish must be measured and a clear photo suitable for species identification must be taken.
- · All fractions of length will be rounded down to the nearest inch.
- · New catch-and-release record must exceed existing record by at least 1 inch.
- Weighing your fish is considered stressful. Catch-and-release entries that are weighed will be placed in the kept (weighed) category.

With the advent of this program, we will no longer calculate weights based on length and girth measurements. Witnesses to the capture of Catch and Release fish entries are desirable, however, the program is honor-based and witnesses are not mandatory.

Fish Weighing Scales Now at a Location Near You

The Arizona Game and Fish Department has placed 26 fish weighing scales at locations across the state. The scales are intended to ease the difficulty many anglers have had finding certified scales to weigh their record fish catches. The purchase of these scales is another example of the partnership between the Nongame Endangered Wildlife Program through the state Tax Checkoff Project, the Sportfish Restoration Program, and anglers. The fate of sportfishing and conservation of aquatic species are firmly connected and the success of each program is integral to the other. Remember to check the appropriate box on your state tax form to contribute to the Nongame Endangered Wildlife Program.

Phoenix Area

Arizona Game and Fish Department

7200 E. University Ave. Mesa, AZ 85207 (480) 981-9400 Hours Mon–Fri 8:00 a.m.– 5:00 p.m. Scale Capacity: 30 pounds

Arizona Game and Fish

Department 2221 W. Greenway Rd. Phoenix, AZ 85023 (602) 942-3000 Hours: Mon–Fri 8:00 a.m.– 5:00 p.m. Scale Capacity: 120 pounds

Apache Lake Marina

P.O. Box 15627

Tortilla Flat, AZ 85290 Hours: Mon–Sun 7:30 a.m.– 5:00 p.m. Scale Capacity: 30 pounds

Canyon Lake Marina

Hours: Mon–Sun 24 hours Scale Capacity: 30 pounds

Saguaro Lake Marina

Hours: Mon–Sun 7:00 a.m.– 5:00 p.m. Scale Capacity: 30 pounds

The Butcher Hook Gas Station

Highway 188 (mp 259) Tonto Basin, AZ 85553 (928) 479-2714 Hours: Mon–Fri 5:00 a.m.– 8:00 p.m. Sat-Sun 5:00 a.m.–9:00 p.m.

Roosevelt Lake Marina Store

Highway 188 Roosevelt, AZ 85545 (928) 467-2245 Hours: Mon-Sun 8:00 a.m.– 5:00 p.m.

Killmer's Kountry Store

HC02 Box 115 Globe, AZ 85501 (928) 425-0700 Hours: Mon–Sun 5:00 a.m.– 7:00 p.m. Scale Capacity: 120 pounds

Liar's Corner

9529 E. Apache Trail Mesa, AZ (480) 986-2515 Hours: Mon–Sat 6:00 a.m.– 6:00 p.m.; Sun 6:00 a.m.–4:00 p.m. Scale Capacity: 30 pounds

Reel Life Taxidermy

19633 S. McQueen Chandler, AZ 85249 (480) 786-4462 Hours: Mon–Sun 8:00 a.m.– 5:00 p.m. Scale Capacity: 120 pounds

Tucson Area

Arizona Game and Fish

Department 555 N. Greasewood Rd. Tucson, AZ (520) 628-5376 Hours: Mon–Fri 8:00 a.m.– 5:00 p.m. Scale Capacity: 30 pounds

Pancho's Baja Tackle

1293 W. Miracle Mile Tucson, AZ (520) 620-6454 Hours: Mon-Fri 9:00 a.m.-6:00 p.m.; Sat 9:00 a.m.-4:00 p.m. Scale Capacity: 30 pounds

Saguaro Bait and Tackle

5552 E. Speedway Tucson, AZ (520) 245-0003 Hours: Mon-Fri 9:30 a.m.-6:00 p.m.; Sat 9:00 a.m.-4:00 p.m. Scale Capacity: 30 pounds

Patagonia Lake

Marina Cove Store at Patagonia Lake State Park

(520) 287-6063 Hours: Mon–Sun 10:00 a.m.– 4:00 p.m. Scale Capacity: 120 pounds

Sierra Vista

KH Outdoors 430 N. 7th St. Sierra Vista, AZ (520) 459-8095 Hours: Mon–Sat 10:00 a.m.– 8:00 p.m. Scale Capacity: 30 pounds

Yuma Area

Arizona Game and Fish

Department 9140 E. 28th St. Yuma, AZ (928) 342-0091 Hours: Mon–Fri 8:00 a.m.– 5:00 p.m. Scale Capacity: 120 pounds

Alamo Lake State Park Ranger Station

38 miles north of Wenden at the lake Hours: Mon–Sun 8:00 a.m.– 5:00 p.m. Scale Capacity: 30 pounds

Fisher's Landing

Martinez Lake Road Yuma, AZ 11 miles W. on Martinez Lake Rd. from Hwy 95 (MP 46.9) Hours: Sun-Thu 7:00 a.m.-7:00 p.m.; Fri-Sat 7:00 a.m.-8:00 p.m. Scale Capacity: 120 pounds

Sportsmen's Hide-A-Way

1645 S. Engler Ave. Yuma, AZ Hours: Mon–Sat 8:00 a.m.– 5:00 p.m. Scale Capacity: 30 pounds

Lake Havasu

Angler's Pro Shop

362 London Bridge Rd., Suite 1 Lake Havasu, AZ Hours: Mon–Sat 6:00 a.m.–6:p.m., Sunday 6:00 a.m.–4:00 p.m. Scale Capacity: 30 pounds

Parker

June's Unique 809 Kofa Parker, AZ Hours: Mon–Sun All hours Ring Bell if Closed Scale Capacity: 30 pounds

Flagstaff Area

Arizona Game and Fish Department 3500 S. Lake Mary Rd. Flagstaff, AZ 86001 (928) 774-5045 Hours: Mon–Fri 8:00 a.m.– 5:00 p.m. Scale Capacity: 30 pounds

Kingman Area

Willow Beach Store 25804 N. Willow Beach Rd. Willow Beach, AZ 86445 (928) 767-4747 Summer Hours: Mon–Sun 7:00 a.m.–7:00 p.m.; Winter Hours: Mon–Sun 9:00 a.m.–5:00 p.m. Scale Capacity: 120 pounds

Pinetop Area

Arizona Game and Fish Department

2878 E. White Mountain Blvd. Pinetop, AZ 85935 (928) 367-4281 Hours: Mon–Fri 8:00 a.m.– 5:00 p.m. Scale Capacity: 30 pounds

Big Lake Store

(928) 521-1387 Hours: Summer 6:00 a.m.– 7:00 p.m.; Spring/Fall 8:00 a.m.– 5:00 p.m.; Closed Winter

Lone Eagle Outdoors

1898 Highway 260 Heber, AZ 85928 (928) 535-4323 Hours: 8:00 a.m.-5:00 p.m. everyday except Wednesdays Scale Capacity: 30 pounds



What is considered a watercraft?

According to the Arizona Game and Fish Laws and Rules, a watercraft is defined as any boat designed to be propelled by machinery, oars, paddles or wind action upon a sail for navigation on the water, or as may be defined by rule of the Commission. (A.R.S. 5-301)

Which watercrafts are required to be registered and numbered?

Any watercraft equipped with a motor, whether fuel or electric powered, is required to be numbered and registered. The original Certificate of Number must be onboard and available for inspection by a law enforcement officer whenever the watercraft is operated. (A.R.S. 5-231)

What is the minimum age for a watercraft operator?

It is illegal for a person under the age of 12 to operate a watercraft with a motor greater than 8 horsepower (which includes personal watercraft) unless:

- · An emergency exists or
- Another person at least 18 years of age is onboard. (A.R.S. 5-341.2(E))

What is the normal waterway traffic pattern?

The normal traffic pattern on the waterways in Arizona is a counterclockwise direction. (*A.R.S. 5-345(D*))

What safety equipment is required to be on board a watercraft?

• Personal Flotation Devices (PFDs or life jackets):

You must carry at least one properly fitted U.S. Coast Guard approved Type I, II, III, or V PFD for each person on board the watercraft.

Every person 12 years of age or younger must wear a U.S. Coast Guard approved PFD whenever they are underway on a watercraft. If your watercraft is 16 feet or more in length, you must carry a Type IV PFD. (A.R.S. 5-331)

• Fire Extinguishers:

All watercraft, unless exempt, must carry a U.S. Coast Guard approved fire extinguisher. (A.R.S. 5-332)

• Navigation Lights:

All watercraft must display appropriate navigation lights while on Arizona waters between sunset and sunrise. Manually propelled boats may use a white light, ready at hand, which can be displayed to prevent a collision with another watercraft. (A.R.S. 5-333)

What is a wakeless speed?

A speed that does not cause the watercraft to create a wake, but in no case in excess of five miles per hour. (A.R.S. 5-343)

Additional Information on Boating

Contact Arizona Game and Fish Department to obtain a copy of the Highlights of Arizona Boating Laws and Rules pamphlet, a complete copy of Arizona's Boating Laws and Rules, additional boating safety information, or boating safety classes at:

Arizona Game and Fish Department

2221 W. Greenway Rd. Phoenix, AZ 85023 (602) 942-3000





Motor Restrictions:

Powerboats restricted to a single electric motor on:

Ackre Lake Arivaca Lake Bear Canyon Lake Black Canyon Lake Bunch Reservoir Carnero Lake Chaparral Park Lake Cluff Ponds Coconino Reservoir Coors Lake Dankworth Pond Dogtown Reservoir Fortuna Lake Goldwater Lake Granite Basin Lake Horsethief Basin Lake Hulsey Lake J.D. Dam Lake Knoll Lake

Lee Valley Lake Lynx Lake **McKellips Park Lake** Pena Blanca Lake Pratt Lake **Quigley Lake Redondo Lake Riggs Flat Lake Roper Lake** Santa Fe Lake Scott's Reservoir Sierra Blanca Lake Soldier Lake Stehr Lake Stoneman Lake **Tunnel Reservoir** Whitehorse Lake Woodland Reservoir Woods Canyon Lake

Powerboats restricted to a single electric motor or a single gasoline engine not exceeding 10 horsepower on:

Ashurst Lake Becker Lake Big Lake Blue Ridge Reservoir Cataract Lake Chevelon Lake Cholla Lake Hot Pond Concho Lake Crescent Lake Fool Hollow Lake Kaibab Lake Kinnikinick Lake Little Mormon Lake Luna Lake Mexican Hay Lake Nelson Reservoir Parker Canyon Lake Rainbow Lake River Reservoir Show Low Lake Whipple Lake White Mountain Lake

No powerboats allowed on:

Frye Mesa Reservoir Rose Canyon Lake Snow Flat Lake (AGFD R12-4-517 (A)(B)(C))

38 Arizona Game and Fish Department • azgfd.gov

What are Aquatic Nuisance Species?

They are plants and animals that could become established in our waters that affect native species diversity, and the recreational, domestic or commercial values of the water.

Some species are especially tenacious and aggressive organisms that can displace native organisms. They also are especially hardy and often easily transferred from one body of water to another on boats, boat trailers, muddy boots, vehicles and bait buckets.

Zebra Mussel: A miniature clam with a yellowish and/or brownish "D" shaped shell, usually with alternating dark and light stripes of color. It was introduced into the Great Lakes from Europe. It does not currently occur in Arizona, but is slowly moving west.



Actual size is about

Giant Salvinia: An aquatic fern with oblong floating leaves, 1/2" to 1-1/2" long. Grows rapidly to cover the surfaces of lakes and streams. Thick mats

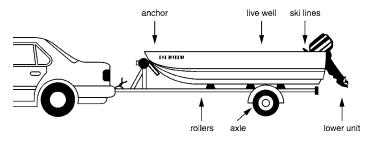


s and streams. Thick mats degrades water quality for fish, impedes boating and fishing. Giant Salvinia are invading the lower Colorado River basin.

What Can You Do?

Once you have pulled your watercraft out of the water:

- Inspect your boat's hull, out-drive, trim plates, trolling plates, motor lower unit, prop guards, transducers, interior boat spaces, and trailer (including frame, axles, wheels, and hitch) before leaving any body of water.
- Drain water from the motor, livewell, bilge, and transom well, at the ramp or access before leaving any body of water.
- Remove any visible plants and animals from your boat, trailer, and other boating equipment before leaving any body of water.
- Wash your boat with hot tap water after boating on known zebra mussel infested waters.



For more information on aquatic nuisance species go to www.protectyourwaters.com.



PROTECT OUR NATURAL LEGACY

Help control crayfish in our waters.

Crayfish are not native to Arizona. They endanger native species and future fishing by:

- · Preying on native and sport fish, amphibians, and invertebrates
- · Competing for habitat and food
- · Destroying the habitat of our rivers, lakes, ponds, and streams

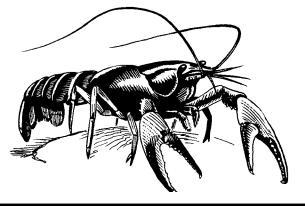
Remove crayfish at every opportunity.

With a valid fishing license, an unlimited number of crayfish may be caught by any of the following methods:

- Minnow trap or crayfish net not exceeding 24 inches on a side or in diameter
- · Cast nets not exceeding a 4-foot radius
- · Seine nets not exceeding 10 feet in length, 4 feet in width
- · Landing nets, dip nets, umbrella nets
- By hand or with any hand-held, non-motorized, non-projectile device

Be careful with the use and disposal of bait crayfish.

- By law, you may only use live crayfish as bait in the same body of water where they were caught.
- Do not throw unused bait crayfish back into the water alive.
- It is unlawful to transport live crayfish (except for that part of southwestern Arizona south of I-10 and west of U.S. Highway 95).



Fish, Fishing and Your Health

Fishing is a great way to spend time with friends and family. Eating fish as a part of a balanced and varied diet is a contributor to your overall health. But, there are also potential health concerns. Fish can accumulate undesired compounds such as mercury and pesticides. Working with the Arizona Department of Environmental Quality, we search for areas where there may be concern for mercury or pesticides in fish to advise the public. Based on advisories from the Arizona Department of Health Services and the Department of Environmental Quality, anglers are advised to limit the consumption of some kinds of fish and aquatic wildlife from the following waters. Check azgfd.gov for updates on consumption advisories.

LOCATION	CONCERN	FISH	WHO IS BEING ADVISED	CONSUMPTION ADVICE	
Namo Lake, Mohave and LaPaz Counties	Mercury	Largemouth bass and	Children under the age of six	Do not consume fish	
	,	Crappie	Women of child-bearing age	One 8-ounce meal per month	
			All other adult women	Three 8-ounce meals per month	
			Adult men	Four 8-ounce meals per month	
		Channel catfish	Children under the age of six	Do not consume fish	
			Women of child-bearing age	One 8-ounce meal per month	
			All other adult women	Five 8-ounce meals per month	
			Adult men	Six 8-ounce meals per month	
rivaca Lake, Pima County	Mercury	Do not consume fish and other aquatic organisms			
oors Lake, Yavapai County	Mercury	Largemouth bass	Children under the age of six	Do not consume fish	
, , , , ,	,	0	Women of child-bearing age	One 8-ounce meal per month	
			All other adult women	Three 8-ounce meals per month	
			Adult men	Four 8-ounce meals per month	
		Bluegill and Crappie	There are no limits on consumption	on	
ysart Drain Canal drains to the Aqua Fria iver on the west side of Phoenix metro area, faricopa County	DDT	Do not consume fish and other aquatic organisms			
ila River from its confluence with the Salt liver down to and including Painted Rocks lorrow Pit Lake, Maricopa County	DDT	Do not consume fish and other aquatic organisms			
lassayampa River from Buckeye Canal down o its confluence with the Gila River, lower four niles, Maricopa County	DDT	Do not consume fish and other aquatic organisms			
ake Mary Upper and Lower, Coconino County	Mercury Do not consume Walleye Limit consumption of other fish to one 8-ounce meal per m				
			Yellow perch and trout stocked int advisory	o these waters are not included in th	
ong Lake, Coconino County	Mercury	Mercury Do not consume fish. Trout in Long Lake are not include		n this advisory	
yman Lake, Apache County	Mercury		Children under the age of 6	Do not consume fish	
			Women of childbearing age and children under the age 16	One meal per month	
			Adult women not in above category and adult men (16 years and older)	Five meals per month	
Painted Rocks Borrow Pit Lake, Maricopa County	DDT Do not consume fish an		d other aquatic organisms		
Parker Canyon Lake, Cochise County	Mercury		Pregnant women, women who may become pregnant, nursing mothers, and children under the age of 16	Do not consume fish	
			Adult women not in above categories and adult men (16 years old or older)	Three meals per month	
			Trout are not included in this advis	sory	
eña Blanca Lake, Santa Cruz County	Mercury Do not consume fish and other aquatic organisms Trout are not included in this advisory				
alt River from 59th Avenue in Phoenix down o its confluence with the Gila River, Maricopa ounty	DDT	Do not consume fish and	l other aquatic organisms		
		y Do not consume fish			
oldiers Annex, Coconino County	Mercury	Do not consume fish			

Monofilament Recovery Program

The Arizona Game and Fish Department is proud to announce the creation of a Monofilament Recovery Program. Arizona's Monofilament Recovery Program is dedicated to helping clean up Arizona's recreation areas and to reducing wildlife losses associated with the litter.

Fishing line (monofilament) can last up to 600 years in the environment. Improperly disposed line can be consumed by, or entangle, many animals including migratory birds and fish. It can also be hazardous to people hiking, swimming, or diving, and to boat motors. Arizona's Monofilament Recovery Program encourages recreationists to properly dispose of used fishing line in trash containers and recycling bins. In addition, by

conducting regular cleanups, we can prevent ospreys, bald eagles, waterfowl, and pets from dangerous and often lethal entanglement. Recycling bins are stationed at local license dealers, tackle shops, boating ramps, and recreation areas throughout Arizona.



Help From Everyone is Needed!

Below are three easy steps to help launch this program:

- Properly dispose of used monofilament in trash containers or recovery bins. Manufacturing companies such as Stren and Berkley convert recovered monofilament into tackle boxes, lures, and artificial fish habitats.
- To reduce fish from breaking line, use the appropriate test line for the desired fish

desired fish and fishing technique, and replace monofilament yearly. Due to Arizona's extreme temperature regimes, fishing line easily becomes damaged or brittle.

 While enjoying Arizona's outdoors, take the initiative and pick-up discarded monofilament and deposit the litter into the nearest recycling bin.



Look for monofilament recovery bins like these at your local license dealers, tackle shops, boat ramps, and recreation areas throughout Arizona.

Lead and Fishing

Some kinds of fishing equipment (sinkers, jigs) are made from lead. Lead can be dangerous to humans and wildlife if eaten or breathed, so it should be treated responsibly. Prolonged and high exposures to lead can cause brain and nerve damage, slowed growth in children, reproductive problems, and high blood pressure in adults. To prevent exposure to lead, handle with care and follow these guidelines:

- Wash your hands after handling sinkers.
- Never put lead in your mouth, including biting lead sinkers to crimp them on your line.
- Never handle or eat food after handling lead sinkers without washing hands first.
- Take proper precautions if melting lead for sinkers at home.



Consider using alternatives
 to load (steel birmuth turner)

to lead (steel, bismuth, tungsten, resin, or glass weights). Avoid using zinc sinkers, they are toxic to waterfowl.

Your physician can give you more information about lead. You can also contact the Arizona Office of Environmental Health at (602) 542-1025.

Preventing the Spread of Whirling Disease

Whirling disease is a parasitic infection that attacks juvenile trout, eventually killing them. The disease is transmitted primarily by live infected fish. Whirling disease is not a human health concern. The Arizona Game and Fish Department continues to monitor and test for any presence of the disease.

You can help prevent the spread of whirling disease in the following ways:

- Do not transport live fish or fish parts from one body of water to another.
- If fishing known infected waters, rinse all mud and debris from equipment and wading gear, and drain water from boats before leaving the infected water.

For more information, visit the Whirling Disease Foundation's Web site at www.whirling-disease.org.



Bald Eagle Closures

The Arizona Game and Fish Department, in cooperation with the Southwestern Bald Eagle Management Committee and land management agencies, closes sensitive bald eagle breeding areas along Arizona's rivers and lakes during six months of the year. The closures prevent entry and deters human activity during critical times of the breeding cycle. For additional information on any closure, contact the Arizona Game and Fish Department, Nongame Branch, (602) 789-3500.

Alamo Lake

Alamo Lake – A portion of upper Alamo Lake may be closed to boats from Jan. 1 to June 30. Contact the Arizona Game and Fish Department, Region IV, Yuma, (928) 342-0091.

Lake Pleasant

Lake Pleasant – No vehicle or foot entry is allowed into the Lower Agua Fria Arm from Dec. 15 to June 15. Contact Maricopa County Parks and Recreation, (928) 501-1710.

Verde River

- Verde River below Sycamore Canyon Wilderness is closed to foot and vehicle traffic from Dec. 1 to June 15. Boating through is allowed. Contact Coconino National Forest, Sedona Ranger District, (928) 282-4119.
- Verde River near Chasm Creek is closed to foot and vehicle entry from Dec. 1 to June 15. Boating through is allowed. Contact Prescott National Forest, Verde Ranger District, (928) 567-4121.
- Verde River near Mule Shoe Bend, allows boats to float through but there is no stopping in the river or landing allowed from Dec. 1 to June 30. Contact Tonto National Forest, Cave Creek Ranger District, (480) 595-3300.
- Verde River below Horseshoe Dam is closed to vehicle or foot entry on the southwest side of the river from Dec. 1 to June 30. Floating through is allowed, but no stopping in the river or landing on the southwest side of the river is allowed. Contact Tonto National Forest, Cave Creek Ranger District, (480) 595-3300.
- Verde River below Bartlett Dam is closed to foot or vehicle entry from Dec. 1 to June 30. Boating through is allowed. Contact Tonto National Forest, Cave Creek Ranger District, (480)595-3300.
- Verde River at the Needle Rock Recreation area is closed to foot and vehicle entry on the east side of the river from Dec. 1 to June 30. Floating through is allowed, but no stopping in the river or landing on east side of river allowed. Contact Tonto National Forest, Cave Creek Ranger District, (480) 595-3300.

Tonto Creek

Tonto Creek from Gisela to 76 Ranch is closed to vehicle or foot entry or floating through allowed from Dec. 1 to June 30. Contact Tonto National Forest, Tonto Basin Ranger District (928) 467-3200.

Tonto Creek inlet to Roosevelt Lake is closed to vehicle and foot entry within 1000 feet of the nest on land, and to boats within 300 feet on water from Dec. 1 to June 30. Contact Tonto National Forest, Tonto Basin Ranger District (928) 467-3200.

Salt River

- Salt River from Horseshoe Bend to Redmond Flat allows boats to float through, but there is no landing or stopping in the river from Dec. 1 to June 30. Contact Tonto National Forest, Globe Ranger District, (928) 402-6200.
- Salt River near Meddler Point is closed to vehicle and foot entry within

1000 feet of the nest on land, and to boats within 300 feet on water from Dec. 1 to June 30. Contact Tonto National Forest, Tonto Basin Ranger District (928) 467-3200.

 Salt River below Stewart Mountain Dam, is closed to vehicle or foot entry on the south side of the river from Dec. 1 to June 30. Floating through is allowed. Contact the Tonto National Forest, Mesa Ranger District, (480) 610-3300.

Becker Lake

Becker Lake – A portion of the lake may be buoyed off to boats and a portion of the shoreline may be closed to foot entry from Feb. 1 through June 30. Contact the Arizona Game and Fish Department, Region I, Pinetop, (928) 367-4281.

Luna Lake

Luna Lake – There is no vehicle or foot traffic allowed on the north side from Jan. 1 to June 15. Contact Apache National Forest, Alpine Ranger District, (928) 339-4384.

Lynx Lake

Lynx Lake – There is no vehicle or foot traffic allowed on the east side of the lake from Dec. 1 to June 30. A portion of the shoreline is also buoyed off restricting boat entry. Contact the Prescott National Forest, Bradshaw Ranger District, (928) 443-8000.

Lower Lake Mary

Lower Lake Mary – There is no vehicle or foot traffic allowed on a portion of the north side of the lake from Jan. 1 to Aug. 30. Contact the Coconino National Forest, Mormon Lake Ranger District, (928) 774-1147.

Young anglers can share pictures and stories



Young anglers can now share the pictures and stories with other junior anglers around the world. The International Game and Fish Association (IGFA) has a "Kids Catches" photo page just for young anglers who want to share their fishing pictures and stories with the rest of the junior anglers around the world. The photos don't have to be of a world record fish, just clear and sharp with a short piece of information on the youngster and his or her catch. The IGFA will pick some favorite pictures for the Web page and some of them will also be included in upcoming issues of the International Junior Angler. To see what's already been posted of some kids and their catches please go to www.igfa.org/kidscatches.asp. If you have a photo you'd like to submit simply e-mail your pictures and stories to Peter Gaube at pgaube@ igfa.org in the junior angler department.

Did You Know...

- Kids under 14 years of age and residents who are blind can fish without a license on all state waters and on any of the Designated Urban Fishing Waters. Anyone 14 or older who wants to fish must buy a license.
- Parents don't need to buy a fishing license to *take* kids fishing, but if parents are going to fish, they will need to buy a license.
- When fishing, kids under 14 are entitled to the regular bag and possession limits on all species *except* trout. When fishing for any trout species in Arizona, unlicensed kids are entitled to one-half the regular limit. For example, if the regular limit is 4 trout, kids under 14 can keep 2 trout.
- The Family Fishing license, available only at Department offices or online at azgfd.gov, is a great value. The primary parent(s) must purchase a license, then it costs only \$2 to purchase a license for each youth 14 through 17 years of age.
- The Youth Combination Hunting and Fishing license (Class F) is also a great value for youth 14 through 20 years of age. It costs less than the price of a General Class A license with Trout Stamp.

Arizona's Free Fishing Day Saturday, June 9, 2007 and June 14, 2008

Take your parents fishing Saturday, June 9, 2007 and June 14, 2008 to help celebrate Arizona's Free Fishing Day. Tell your parents that no fishing license will be required

Incense Will be required on that day on all state or urban waters or from shore on the Colorado River. Check the Arizona Game and Fish Department's Web site at azgfd.gov for special fishing clinic programs around the state on June 9, 2007 and June 14, 2008. For additional information about Free Fishing Day in Arizona, see R12-4-311 on page 49 of these regulations.



Take the pledge to take someone fishing

You likely remember your very first fishing trip and who took you. And odds are pretty good that it was that experience that's directly responsible for why you're still fishing today.

That's what "Anglers' Legacy" is all about – simply giving back what you've been given, and making your promise to introduce somebody new to the activity that you love. Join thousands of your peers and make a real difference.

So, take someone fishing – a family member, co-worker, neighbor, acquaintance at church or, perhaps, the mechanic who works on your car. Become part of Anglers' Legacy today, the group of folks from all across the country who, like you, are giving back. There's no membership fee and no obligation. You're just making a promise to do your part to share your knowledge and expertise with someone new.

Take the Anglers' Legacy pledge today at www.anglerslegacy.com.

On The Net–Internet Fishing Hot Spots

azgfd.gov Visit the Arizona Game and Fish Web site to learn more about where to fish, weekly fishing reports, stocking schedules, sport fish species, rod loaner locations, sport fishing clinics and a lot more. You can also sign up online to receive the latest news and information on wildlife issues and events, education programs, fishing reports and urban fishing news.

www.fishingworks.com Fishing Works is a great Web site for kids and parents. The Kids Fishing section offers hundreds of fishing related links for kids and parents.

www.fishnkids.com The Fish-n-Kids site is sponsored by ProBass Networks and is a great site for kids who love to fish and want to share their fishing experiences with other kids.

www.kids-fishing.com Kids All-American Fishing (KAAF) was created to introduce as many young people as possible to the recreation of fishing. This Web site provides information on how to participate in Kids All-American Fishing programs or even how to bring a KAAF event to your community.

www.statefishart.com For young anglers, who like to draw, paint or color, this Web site offers you a chance to show your work, win some cool prizes and learn about Arizona's State fish.

www.boatingsidekicks.com Boating Safety Sidekicks is an interactive Web site designed for kids to learn more about boating and fishing. It is very interactive with lots of cool games, graphics and sounds.

Department Sportfishing Education instructors teach introductory fishing skills to people of all ages. Each year over 14,000 people participated in clinics statewide. Fishing rods and reels, bait, tackle, and educational materials are supplied at no charge.

For information about fishing clinics, call:

Arizona Game and Fish Department 2221 W. Greenway Road Phoenix, AZ 85023 (602) 789-3235

Or visit our Web site at azgfd.gov



Arizona Revised Statutes, Title 17 Laws

A.R.S. 17-101 Definitions

A. In this title, unless the context otherwise requires:

- "Angling" means the taking of fish by one line and not to exceed two hooks, by one line and one artificial lure, which may have attached more than one hook, or by one line and not to exceed two artificial flies or lures.
- "Bag limit" means the maximum limit, in number or amount, of wildlife which may lawfully be taken by any one person during a specified period of time.
- 3. "Closed season" means the time during which wildlife may not be lawfully taken.
- 4. "Commission" means the Arizona game and fish commission.
- "Department" means the Arizona game and fish department.
- 6. "Device" means any net, trap, snare, salt lick, scaffold, deadfall, pit, explosive, poison or stupefying substance, crossbow, firearm, bow and arrow, or other implement used for taking wildlife. Device does not include a raptor or any equipment used in the sport of falconry.
- 7. "Falconry" means the sport of hunting or taking quarry with a trained raptor.
- "Fishing" means to lure, attract or pursue aquatic wildlife in such a manner that the wildlife may be captured or killed.
- "Fur dealer" means any person engaged in the business of buying for resale the raw pelts or furs of wild mammals.
- 10. "Guide" means a person who, for pay, aids or assists any person in taking wildlife.
- 11. "License year" means the twelve-month period between January 1 and December 31, inclusive.
- 12. "Nonresident" means a citizen of the United States or an alien who has not been a bona fide resident of the state of Arizona for six months immediately preceding the date of application for a license.
- 13. "Open season" means the time during which wildlife may be lawfully taken.
- 14. "Possession limit" means the maximum limit, in number or amount of wildlife, which may be possessed at one time by any one person.
- 15. "Resident" means a person who has been a bona fide resident of the state of Arizona for six months immediately preceding the date of application for a license, or a member of the armed forces who has been stationed in Arizona for a period of thirty days immediately preceding the date of application for a license.
- 16. "Road" means any maintained right-of-way for public conveyance.
- 17. "Statewide" means all lands except those areas lying within the boundaries of state and federal refuges, parks and monuments, unless specifically provided differently by commission order.

- 18. "Take" means pursuing, shooting, hunting, fishing, trapping, killing, capturing, snaring or netting wildlife or the placing or using of any net or other device or trap in a manner that may result in the capturing or killing of wildlife.
- "Taxidermist" means any person who engages for hire in the mounting, refurbishing, maintaining, restoring or preserving of any display specimen.
- "Traps" or "trapping" means taking wildlife in any manner except with a gun or other implement in hand.
- "Wild" means, in reference to mammals and birds, those species which are normally found in a state of nature.
- 22. "Wildlife" means all wild mammals, wild birds and the nests or eggs thereof, reptiles, amphibians, mollusks, crustaceans, and fish, including their eggs or spawn.
- 23. "Zoo" means a commercial facility open to the public where the principal business is holding wildlife in captivity for exhibition purposes.
- B. The following definitions of wildlife shall apply:
 - Aquatic wildlife are all fish, amphibians, mollusks, crustaceans and soft-shelled turtles.
 - Game mammals are deer, elk, bear, pronghorn (antelope), bighorn sheep, bison (buffalo), peccary (javelina), mountain lion, tree squirrel and cottontail rabbit.
 - Big game are wild turkey, deer, elk, pronghorn (antelope), bighorn sheep, bison (buffalo), peccary (javelina), bear and mountain lion.
 - 4. "Trophy" means:
 - (a) A mule deer buck with at least four points on one antler, not including the eye-guard point.
 - (b) A whitetail deer buck with at least three points on one antler, not including the eye-guard point.
 - (c) A bull elk with at least six points on one antler, including the eye-guard point and the brow tine point.
 - (d) A pronghorn (antelope) buck with at least one horn exceeding or equal to fourteen inches in total length.
 - (e) Any bighorn sheep.
 - (f) Any bison (buffalo).
 - 5. Small game are cottontail rabbits, tree squirrels, upland game birds and migratory game birds.
 - 6. Fur-bearing animals are muskrats, raccoons, otters, weasels, bobcats, beavers, badgers and ringtail cats.
 - 7. Predatory animals are foxes, skunks, coyotes and bobcats.
 - Nongame animals are all wildlife except game mammals, game birds, fur-bearing animals, predatory animals and aquatic wildlife.
 - 9. Upland game birds are quail, partridge, grouse and pheasants.
 - 10. Migratory game birds are wild waterfowl, includ-

ing ducks, geese and swans; sandhill cranes; all coots, all gallinules, common snipe, wild doves and bandtail pigeons.

- 11. Nongame birds are all birds except upland game birds and migratory game birds.
- 12. Raptors are birds that are members of the order of falconiformes or strigiformes and include falcons, hawks, owls, eagles and other birds that the commission may classify as raptors.
- 13. Game fish are trout of all species, bass of all species, catfish of all species, sunfish of all species, northern pike, walleye and yellow perch.
- 14. Nongame fish are all the species of fish except game fish.
- 15. Trout means all species of the family salmonidae, including grayling.

A.R.S. 17-301

Times when wildlife may be taken; exceptions; methods of taking

- A. A person may take wildlife, except aquatic wildlife, only during daylight hours unless otherwise prescribed by the commission. A person shall not take any species of wildlife by the aid or with the use of a jacklight, other artificial light, or illegal device, except as provided by the commission.
- B. A person shall not take wildlife, except aquatic wildlife, or discharge a firearm or shoot any other device from a motor vehicle, including an automobile, aircraft, train or powerboat, or from a sailboat, boat under sail, or a floating object towed by powerboat or sailboat except as expressly permitted by the commission. No person may knowingly discharge any firearm or shoot any other device upon, from, across or into a road or railway.
- C. Fish may be taken only by angling unless otherwise provided by the commission. The line shall be constantly attended. In every case the hook, fly or lure shall be used in such manner that the fish voluntarily take or attempt to take it in their mouths.

(law not cited in entirety)

A.R.S. 17-303

Taking or driving wildlife

It is unlawful for any person, except by commission order, to enter upon a game refuge or other area closed to hunting, trapping or fishing and take, drive or attempt to drive wildlife from such areas.

A.R.S. 17-304

Prohibition by landowner upon hunting; posting; exception

- A. Landowners or lessees of private land who desire to prohibit hunting, fishing or trapping on their lands without their written permission shall post such lands closed to hunting, fishing or trapping using notices or signboards.
- B. State or federal lands including those under lease may not be posted except by consent of the commission

Arizona Revised Statutes, Title 17 Laws

- C. The notices or signboards shall meet all of the following criteria:
 - 1. Be not less than eight inches by eleven inches with plainly legible wording in capital and bold-faced lettering at least one inch high.
 - Contain the words "no hunting", "no trapping" or "no fishing" either as a single phrase or in any combination.
 - 3. Be conspicuously placed on a structure or post at least four feet above ground level at all points of vehicular access, at all property or fence corners and at intervals of not more than one-quarter mile along the property boundary, except that a post with one hundred square inches or more of orange paint may serve as the interval notices between property or fence corners and points of vehicular access. The orange paint shall be clearly visible and shall cover the entire above ground surface of the post facing outward and on both lateral sides from the closed area.
- D. The entry of any person for the taking of wildlife shall not be grounds for an action for trespassing unless the land has been posted pursuant to this section.

A.R.S. 17-306

Importation, transportation, release or possession of live wildlife

No person shall import or transport into the state or sell, trade or release within the state or have in his possession any live wildlife except as authorized by the commission or as defined in title 3, chapter 16.

A.R.S. 17-309 Violations; Classifications

- A. Unless otherwise prescribed by this title, it is unlawful for a person to:
 - 1. Violate any provision of this title or any rule adopted pursuant to this title.
 - Take, possess, transport, buy, sell or offer or expose for sale wildlife except as expressly permitted by this title.
 - Destroy, injure or molest livestock, growing crops, personal property, notices or signboards, or other improvements while hunting, trapping or fishing.
 - Discharge a firearm while taking wildlife within one-fourth mile of an occupied farmhouse or other residence, cabin, lodge or building without permission of the owner or resident.
 - Take a game bird, game mammal or game fish and knowingly permit an edible portion thereof to go to waste, except as provided in section 17-302.
 - 6. Take big game, except bear or mountain lion, with the aid of dogs.
 - Make more than one use of a shipping permit or coupon issued by the commission.
 - 8. Obtain a license or take wildlife during the period for which the person's license has been revoked or suspended or the person has been denied a license.

- 9. Litter hunting and fishing areas while taking wildlife.
- Possess while hunting any contrivance designed to silence, muffle or minimize the report of a firearm.
- 11. Take wildlife during the closed season.
- Take wildlife in an area closed to the taking of that wildlife.
- 13. Take wildlife with an unlawful device.
- 14. Take wildlife by an unlawful method.
- 15. Take wildlife in excess of the bag limit.
- 16. Possess wildlife in excess of the possession limit.
- 17. Possess or transport any wildlife or parts of the wildlife which was unlawfully taken.
- 18. Possess or transport the carcass of big game without a valid tag being attached.
- 19. Use the edible parts of any game mammal or any part of any game bird or nongame bird as bait.
- 20. Possess or transport the carcass or parts of a carcass of any wildlife which cannot be identified as to species and legality.
- 21. Take game animals, game birds and game fish with an explosive compound, poison or any other deleterious substances.
- Import into this state or export from this state the carcass or parts of a carcass of any wildlife unlawfully taken or possessed.
- B. Unless a different or other penalty or punishment is specifically prescribed a person who violates any provision of this title, or who violates or fails to comply with a lawful order or rule of the commission, is guilty of a class 2 misdemeanor.
- C. A person who knowingly takes any big game during a closed season or who knowingly possesses, transports or buys any big game which was unlawfully taken during a closed season is guilty of a class 1 misdemeanor.
- D. A person is guilty of a class 6 felony who knowingly:
 - 1. Barters, sells or offers for sale any big game or parts of big game taken unlawfully.
 - 2. Barters, sells or offers for sale any wildlife or parts of wildlife unlawfully taken during a closed season.
 - Barters, sells or offers for sale any wildlife or parts of wildlife imported or purchased in violation of this title or a lawful rule of the commission.
 - 4. Assists another person for monetary gain with the unlawful taking of big game.
 - 5. Takes or possesses wildlife while under permanent revocation under section 17-340, subsection B.
- E. A peace officer who knowingly fails to enforce a lawful rule of the commission or this title is guilty of a class 2 misdemeanor.

A.R.S. 17-314

Civil liability; illegal taking or wounding

- A. The commission or any officer charged with enforcement of the laws relating to game and fish, if so directed by the commission, may bring a civil action in the name of the state against any person unlawfully taking, wounding or killing, or unlawfully in possession of, any of the following wildlife, or part thereof, and seek to recover the following minimum sums as damage:
 - 1. For each turkey or javelina \$500.00
 - For each bear, mountain lion, antelope or deer, other than trophy \$1,500.00
 - 3. For each elk or eagle, other than trophy or endangered species \$2,500.00
 - 4. For each predatory, fur-bearing or nongame animal \$ 250.00
 - For each small game or aquatic wildlife animal \$ 50.00
 - 6. For each trophy or endangered species animal \$8,000.00
- B. No verdict or judgment recovered by the state in such action shall be for less than the sum fixed in this section. The minimum sum that the commission may seek to recover as damages from a person pursuant to this section may be doubled for a second verdict or judgment and tripled for a third verdict or judgment. The action for damages may be joined with an action for possession, and recovery had for the possession as well as the damages.
- C. The pendency or determination of an action for damages or payment of a judgment, or the pendency or determination of a criminal prosecution for the same taking, wounding, killing or possession, is not a bar to the other, nor does either affect the right of seizure under any other provision of the laws relating to game and fish.
- D. All monies recovered pursuant to this section shall be placed in the wildlife theft prevention fund..

A.R.S. 17-331

License or proof of purchase required; violation of child support order

- A. Except as provided by this title or commission order, a person shall not take any wildlife in this state without a valid license or a commission approved proof of purchase. The person shall carry the license or proof of purchase and produce it upon request to any game ranger, wildlife manager or peace officer.
- B. A certificate of noncompliance with a child support order issued pursuant to section 25-518 invalidates any license or proof of purchase issued to the support obligor for taking wildlife in this state and prohibits the support obligor from applying for any additional licenses issued by an automated drawing system under this title.
- C. On receipt of a certificate of compliance with a child support order from the court pursuant to section 25-518 and without further action:

Arizona Revised Statutes, Title 17 Laws

- Any license or proof of purchase issued to the support obligor for taking wildlife that was previously invalidated by a certificate of noncompliance and that has not otherwise expired shall be reinstated.
- Any ineligibility to apply for any license issued by an automated drawing system shall be removed.

A.R.S. 17-335

Minors; blind residents &

A. A blind resident or a resident or nonresident under the age of fourteen years may fish without a license and shall be entitled to the same privileges as the holder of a valid license, except that such person shall be entitled only to one-half the legal bag and possession limit of trout.

(law not cited in entirety)

A.R.S. 17-336

Complimentary licenses &

The commission may issue a complimentary license to:

- A pioneer seventy years of age or older who has been a resident of this state for twenty-five or more consecutive years immediately preceding application for the license. The pioneer license is valid for the lifetime of the licensee, and the commission shall not require renewal of the license.
- A veteran of the armed forces of the United States who has been a resident of this state for one year or more immediately preceding application for the license and who is receiving compensation from the United States government for permanent service connected disabilities rated as one hundred per cent disabling.

A.R.S. 17-340

Revocation, suspension and denial of right to obtain license; notice; violation; classification

- A. Upon conviction or after adjudication as a delinquent juvenile as defined in section 8-201 and in addition to other penalties prescribed by this title, the commission, after a public hearing, may revoke or suspend a license issued to any person under this title and deny the person the right to secure another license to take or possess wildlife for a period of not to exceed five years for:
 - Unlawful taking, unlawful selling, unlawful offering for sale, unlawful bartering or unlawful possession of wildlife.
 - 2. Careless use of firearms which has resulted in the injury or death of any person.
 - Destroying, injuring or molesting livestock, or damaging or destroying growing crops, personal property, notices or signboards, or other improvements while hunting, trapping or fishing.
 - 4. Littering public hunting or fishing areas while taking wildlife.
 - 5. Knowingly allowing another person to use the

person's big game tag, except as provided by section 17-332, subsection D.

- 6. A violation of section 17-303, 17-304 or 17-341.
- A violation of section 17-309, subsection A, paragraph 1 involving any unlawful use of aircraft to take, assist in taking, harass, chase, drive, locate or assist in locating wildlife.
- B. On conviction or after adjudication as a delinquent juvenile and in addition to any other penalties prescribed by this title:
 - For a first conviction or a first adjudication as a delinquent juvenile, for unlawfully taking or wounding wildlife at any time or place, the commission, after a public hearing, may revoke, suspend or deny a person's privilege to take wildlife for a period of up to five years.
 - For a second conviction or a second adjudication as a delinquent juvenile, for unlawfully taking or wounding wildlife at any time or place, the commission, after a public hearing, may revoke, suspend or deny a person's privilege to take wildlife for a period of up to ten years.
 - 3. For a third conviction or a third adjudication as a delinquent juvenile, for unlawfully taking or wounding wildlife at any time or place, the commission, after a public hearing, may revoke, suspend or deny a person's privilege to take wildlife permanently.
- C. In accordance with title 41, chapter 6, article 10 and notwithstanding subsection A of this section, any person who is assessed civil damages under section 17-314 for the unlawful taking or possession of wildlife may be denied the right to secure a license to take wildlife until damages have been paid in full.
- D. On receiving a report from the licensing authority of a state which is a party to the wildlife violator compact, adopted under chapter 5 of this title, that a resident of this state has failed to comply with the terms of a wildlife citation, the commission, after a public hearing, may suspend any license issued under this title to take wildlife until the licensing authority furnishes satisfactory evidence of compliance with the terms of the wildlife citation.
- E. In carrying out the provisions of this section the director shall notify the licensee, within one hundred eighty days after conviction, to appear and show cause why the license should not be revoked, suspended or denied. The notice may be served personally or by certified mail sent to the address appearing on the license.
- F. The commission shall furnish to license dealers the names and addresses of persons whose licenses have been revoked or suspended, and the periods for which they have been denied the right to secure licenses.
- G. The commission may use the services of the office of administrative hearings to conduct hearings and to make recommendations to the commission pursuant to this section..

A.R.S. 17-341

Applying for or obtaining license or permit by fraud or misrepresentation; classification

- A. It is unlawful for a person to knowingly apply for, or to obtain, by fraud or misrepresentation a license or permit to take wildlife and a license or permit so obtained is void and of no effect from the date of issuance thereof.
- B. Any person who violates this section is guilty of a class 2 misdemeanor.

A.R.S. 17-342 Colorado river special use permit

- A. A person taking fish or amphibians for purposes other than for profit from or while on a boat or other floating device on all waters of the Colorado river south of the Nevada-Arizona boundary shall have in his possession a valid angling or fishing license issued by either the state of Arizona or the state of California. In addition to one of the above described licenses, such person shall have in his possession a valid California or Arizona-Colorado river special use permit, as provided by sections 17-343 and 17-344, which shall be obtained on payment of a fee to be fixed by the commission at not to exceed four dollars. Such a permit shall not be required to take fish or amphibians from canals, drains or ditches used to carry water from the Colorado river for irrigation or domestic purposes.
- B. A person having in his possession a valid Arizona fishing license must have a California-Colorado river special use permit to legally fish the waters described in subsection A of this section. A person having in his possession a valid California angling license must have an Arizona-Colorado river special use permit to legally fish the waters described in subsection A of this section. Such special use permit when accompanied by the proper license will allow the holder to fish in any portion of such waters and permit him to enter the waters from any point.
- C. Shore line fishing does not require a Colorado river special use permit as long as the fisherman remains on the shore of the state from which he holds a valid license and does not embark on the water.

R12-4-101 Definitions

- A. In addition to the definitions provided in A.R.S. § 17-101, R12-4-401, and R12-4-501, the following definitions apply to this Chapter, unless the context otherwise requires:
 - "Artificial lures and flies" means man-made devices intended as visual attractants for fish and does not include living or dead organisms or edible parts of those organisms, natural or prepared food stuffs, artificial salmon eggs, artificial corn, or artificial marshmallows.
 - 2. "Bonus point" means a credit that authorizes the Department to issue an applicant an additional computer-generated random number.
 - "Commission Order" means a document adopted by the Commission that does any or all of the following: open, close, or alter seasons and open areas for taking wildlife; specify wildlife that may or may not be taken; set bag or possession limits for wildlife; or set the number of permits available for limited hunts.
 - "Crayfish net" means a net that does not exceed 36 inches on a side or in diameter and is retrieved by means of a hand-held line.
 - 5. "Hunt area" means a game management unit, portion of a unit, or group of units opened to hunting by a particular hunt number.
 - "Hunt number" means the number assigned by Commission Order to any hunt area where a limited number of hunt permits is available.
 - 7. "Hunt permits" means the number of hunt permit-tags made available to the public as a result of a Commission Order.
 - "Hunt permit-tag" means a tag for a hunt for which a Commission Order has assigned a hunt number.
 - "Identification number" means a number assigned to each applicant or license holder by the Department, as prescribed in R12-4-111.
 - "License dealer" means a business authorized to sell hunting, fishing, and other licenses under to R12-4-105.
 - 11. "Live baitfish" means any species of live freshwater fish designated by Commission Order as lawful for use in taking aquatic wildlife under R12-4-317.
 - 12. "Management unit" means an area established by the Commission for management purposes.
 - 13. "Minnow trap" means a trap with dimensions that do not exceed 12 inches in depth, 12 inches in width and 24 inches in length.
 - 14. "Muzzle-loading handgun" means a firearm intended to be fired from the hand, incapable

of firing fixed ammunition, having a single barrel and single chamber, and loaded through the muzzle with black powder or synthetic black powder and a single projectile.

- 15. "Muzzle-loading rifle" means a firearm intended to be fired from the shoulder, incapable of firing fixed ammunition, having a single barrel and single chamber, and loaded through the muzzle with black powder or synthetic black powder and a single projectile.
- 16. "Nonpermit-tag" means a tag for a hunt for which a Commission Order does not assign a hunt number and the number of tags is not limited.
- 17. "Restricted nonpermit-tag" means a tag issued for a supplemental hunt under R12-4-115.
- 18. "Simultaneous fishing" means taking fish by using two lines and not more than two hooks or two artificial lures or flies per line.
- 19. "Sink box" means a low floating device with a depression that affords a hunter a means of concealment beneath the surface of the water.
- 20. "Stamp" means a form of authorization in addition to a license that allows the license holder to take wildlife specified by the stamp. The Department shall issue a stamp by one of the following methods:
 - Print the name of the stamp on the applicable license;
 - Print the name of the stamp on a separate license form that the license holder shall attach to or carry with the applicable license; or
 - c. Provide an actual stamp with an adhesive backing that the license holder shall affix to the back of the applicable license and signs across the face of the stamp.
- 21. "Tag" means the authorization that an individual is required to obtain from the Department under A.R.S. Title 17 and 12 A.A.C. 4 before taking certain wildlife.
- 22. "Waterdog" means the larval or metamorphosing stage of salamanders.
- 23. "Wildlife area" means an area established under 12 A.A.C. 4, Article 8.

R12-4-117

Indian Reservations

A state license, tag, or permit is not required to hunt or fish on any Indian reservation in this state. Wildlife lawfully taken on an Indian reservation may be transported or processed anywhere in the state if it can be identified as to species and legality as provided in A.R.S. § 17-309(A)(20). All wildlife transported is subject to inspection under the provisions of A.R.S. § 17-211(E)(4).

R12-4-305

Possessing, Transporting, Importing, Exporting, and Selling Carcasses or Parts of Wildlife

- A. For the purposes of this Section, "evidence of legality" means:
 - The wildlife is identifiable as the "legal wildlife" prescribed by Commission order, which may include evidence of species, gender, antler or horn growth, maturity and size; and
 - 2. The wildlife is accompanied by the applicable license, tag, separated portion of a tag under R12-4-302, stamp or permit required by law.
- B. An individual shall ensure that evidence of legality remains with the carcass or parts of a carcass of any wild mammal, bird, or reptile that the individual possesses or transports, until arrival at the individual's permanent abode, a commercial processing plant, or the place where the wildlife is to be consumed.
- An individual may import into this state carcasses or parts of carcasses of wildlife that have been lawfully taken in another state or country if accompanied by evidence of legality.
- K. An individual may import into this state the carcasses or parts of aquatic wildlife that have been lawfully taken in another state or country if accompanied by evidence of legality, and if transported and exported in accordance with the laws of the state or country of origin.
- L. An individual in possession of or transporting the carcasses of any freshwater fish that have been taken within this state shall ensure that the head, tail, or skin is attached so that the species can be identified, numbers counted, and any required length determined.
- M. An individual in possession of a carp (Cyprinus carpio) or buffalofish (Ictiobus spp.) carcass taken under Commission order may sell the carcass.

(law not cited in entirety)

12-4-308

Wildlife Inspections, Check Stations, and Roadblocks

- A. The Department has the authority to establish mandatory wildlife check stations. The Department shall publish the location, check-in requirements, and check-out requirements for a season with the published Commission order establishing the season.
 - Hunters shall personally check in at a wildlife check station before hunting in a season with a published check-in requirement.
 - 2. The Department shall ensure that wildlife check stations with a published check-in requirement are open continuously from 8:00 a.m. the day before the season until 8:00 p.m. the first day of the season, and from 8:00 a.m. to 8:00 p.m. during each day of the season.

- Hunters shall personally check out after hunting in a season with a published check-out requirement, and shall present for inspection any wildlife taken and display any license, tag, or permit required for taking or transporting wildlife.
- 4. The Department shall ensure that wildlife check stations with a published check-out requirement are open continuously from 8:00 a.m. to 8:00 p.m. during each day of the season and remain open until 12:00 noon on the day following the close of the season.
- C. The Director or Director's designee may establish vehicle roadblocks at specific locations when necessary to ensure compliance with applicable wildlife laws. Any occupant of a vehicle at a roadblock shall, upon request, present for inspection all wildlife in possession, and produce and display any license, tag, stamp, or permit required for taking or transporting wildlife.
- D. This Section does not limit the game ranger or wildlife manager's authority to conduct stops, searches, and inspections under A.R.S. §§ 17-211(D) and 17-331, or to establish voluntary wildlife survey stations to gather biological information.

(law not cited in entirety)

R12-4-310 Fishing Permits

- A. The Department may issue a Fishing Permit to state, county, or municipal agencies or departments and to nonprofit organizations licensed by or contracted with the Department of Economic Security or Department of Health Services, whose primary purpose is to provide physical or mental rehabilitation or training for individuals with physical, developmental, or mental disabilities. The permit will allow individuals with physical, developmental, or mental disabilities to fish without a fishing license. The permit will authorize this activity for up to 20 individuals for the two days specified on the permit upon any public waters except that fishing in the waters of the Colorado River is restricted to fishing from the Arizona shoreline only, unless the persons fishing under the authority of the permit also possess a valid Colorado River stamp from the adjacent state. The individuals fishing under the authority of the permit shall comply with other statutes, Commission orders, and rules not contained in this Section.
- B. An applicant for a Fishing Permit shall provide the following to the Department:
 - 1. A completed application form obtained from the Department that contains:
 - a. The name, address, and telephone number of the agency, department, or nonprofit organization requesting the permit;
 - b. The name, position title, and telephone

number of the individual who will be responsible for supervising the individuals who will be fishing under the authority of the permit;

- c. The total number of individuals who will be fishing under the authority of the permit;
- d. The dates of the two days for which the permit will be valid; and
- e. The location for which the permit will be valid.
- Nonprofit organizations shall also submit documentation that they are licensed by or have a contract with the Department of Economic Security or the Department of Health Services for the purpose of providing rehabilitation or treatment services to individuals or groups with physical, developmental, or mental disabilities.
- C. The Department shall issue or deny the Fishing Permit to an applicant within 30 calendar days of receiving an application.
- D. The Fishing Permit permittee shall provide one hour of instruction on fish identification, fishing ethics, safety, and techniques to the individuals who will be fishing under authority of the permit. The Department shall provide the lesson plan for this instruction to the permittee.
- E. Each individual fishing without a license under the authority of the Fishing Permit may take only one-half the regular bag limit established by Commission order for any species, unless the regular bag limit is one, in which case the permit authorizes the regular limit.
- F. The permittee shall submit a report to the Department not later than 30 days after the end of the authorized fishing dates. The Department may deny issuance of future Fishing Permits to permittees who fail to submit the report. The permittee shall report on a form available from the Department:
 - 1. The Fishing Permit number and the information contained in the permit;
 - 2. The total number of individuals who fished and total hours fished;
 - 3. The total number of fish caught, kept, and released, by species.

R12-4-311

Exemptions from Requirement to Possess an Arizona Fishing License while Taking Aquatic Wildlife

- A. A fishing license is not required to take aquatic wildlife from private waters that are not open to the public and not managed by the Department.
- B. An individual may take terrestrial mollusks or crustaceans from private property without a fishing license.
- C. Any individual fishing in Arizona on the designated

Saturday during National Fishing and Boating Week may fish without an Arizona fishing license if the individual's privilege to take aquatic wildlife has not been revoked by the Commission. The provisions of this subsection apply to all waters except the Colorado River adjacent to California and Nevada, where fishing without a license is limited to the shoreline, unless the state with concurrent jurisdiction removes licensing requirements on the same day. The provisions of this subsection do not apply to Reservation lands except as authorized by tribal governments.

D. An individual participating in an introductory fishing clinic organized, sanctioned, and sponsored by the Department may fish without a fishing license while an authorized Department instructor is present.

R12-4-312

Special Use Permits and Stamps for Fishing on Waters with Shared Jurisdiction

- A. Any individual fishing from a watercraft or other floating device or object on the waters of Lake Mead, Lake Mohave, or that portion of the Colorado River that forms the mutual boundary between Arizona and Nevada, shall have in possession:
 - A valid Arizona-Colorado River special use stamp affixed to a valid Arizona fishing license, or
 - 2. A valid Nevada-Colorado River special use stamp affixed to a valid Nevada fishing license.
- B. Any individual fishing from the Arizona shorelines of the waters named in subsection (A), unless exempted by R12-4-310 or R12-4-311, shall have in possession either:
 - 1. A valid Arizona fishing license, unless exempted under A.R.S. § 17-335; or
 - 2. A valid Nevada-Colorado River special use stamp affixed to a valid Nevada fishing license.
- C. Any individual fishing in the waters of Mittry Lake or Topock Marsh, unless exempted by R12-4-310 or R12-4-311, shall have in possession either:
 - 1. A valid Arizona fishing license, unless exempted under A.R.S. § 17-335; or
 - 2. A valid Arizona-Colorado River special use permit stamp affixed to a valid California fishing license.
- D. Any individual fishing in the Arizona portion of Lake Powell, unless exempted by R12-4-310 or R12-4-311, shall have in possession either:
 - 1. A valid Arizona fishing license, unless exempted under A.R.S. § 17-335; or
 - 2. A valid Arizona-Lake Powell stamp affixed to a valid Utah resident fishing license.
- E. The requirements of this Section are in addition

to those contained in A.R.S. §§ 17-342, 17-343, and 17-344.

R12-4-313

Lawful Methods of Taking Aquatic Wildlife

- A. An individual may take aquatic wildlife as defined in A.R.S. § 17-101, subject to the restrictions prescribed in R12-4-303, R12-4-317, and this Section. Aquatic wildlife may be taken during the day or night and may be taken using artificial light as prescribed in A.R.S. § 17-301.
- B. The Commission may, through Commission order, prescribe legal sizes for possession of aquatic wildlife.
- C. An individual may take aquatic wildlife by angling or simultaneous fishing as defined in R12-4-101 with any bait, artificial lure, or fly subject to the following restrictions. An individual:
 - Shall not possess aquatic wildlife other than aquatic wildlife prescribed by Commission order;
 - 2. Shall not use the flesh of game fish, except sunfish of the genus Lepomis, as bait;
 - May use live baitfish, as defined in R12-4-101, only in areas designated by Commission order; and
 - 4. Shall not use waterdogs as live bait in that portion of Santa Cruz County lying east and south of State Highway 82 or that portion of Cochise County lying west of the San Pedro River and south of State Highway 82.
- D. In addition to angling, an individual may also take the following aquatic wildlife using the following methods, subject to the restrictions of R12-4-303, R12-4-317, and this Section:
 - Carp (Cyprinus carpio), buffalofish, mullet, tilapia, goldfish, and shad may also be taken by bow and arrow, crossbow, snare, gig, spear, spear gun, or snagging. Except for snagging, an individual shall not practice any of these methods of take within 200 yards of any boat dock or designated swimming area.
 - 2. Striped bass may also be taken by spear or spear gun in waters designated by Commission order.
 - 3. Live baitfish may also be taken for personal use as bait by:
 - a. A cast net not to exceed a radius of four feet measured from the horn to the leadline;
 - b. A minnow trap, as defined in R12-4-101;
 - c. A seine net not to exceed 10 feet in length and four feet in width; or
 - d. A dip net.
 - 4. Amphibians, soft-shelled turtles, mollusks, and crustaceans may also be taken by minnow trap, crayfish net, hand, or with any handheld, non-motorized implement that does not discharge a projectile, unless otherwise

permitted by this Section.

- 5. In addition to the methods described in subsection (D)(4) of this Section, bullfrogs may also be taken by bow and arrow, crossbow, or slingshot.
- In addition to the methods described in subsection (D)(4) of this Section, crayfish may also be taken with the following devices:
 - a. A trap not more than three feet in the greatest dimension; or
 - b. A seine net not larger than ten feet in length and four feet in width.
- E. An individual who uses a crayfish and minnow trap shall attach a water-resistant identification tag to the trap if it is unattended. The tag shall include the legible name, address, and fishing license number of the individual using the trap. An individual using a crayfish and minnow trap shall raise and empty the trap daily.

R12-4-315

Possession of Live Fish; Unattended Live Boxes and Stringers

- A. An individual may possess fish taken alive under R12-4-313 on the waters where taken, except when the take or possession is expressly prohibited by the provisions of R12-4-313 or R12-4-317, but the individual shall not transport the fish alive from the waters where taken except as allowed in R12-4-316.
- B. An individual who places any unattended live boxes or stringers holding fish shall attach water resistant identification legibly bearing the name, address, and fishing license number of the individual using and holding fish in the live box or stringer.

R12-4-316

Possession, Transportation, or Importation of Live Baitfish, Crayfish, or Waterdogs

- A. An individual may possess live baitfish, crayfish, or waterdogs for use as live bait only in accordance with this Section and R12-4-317.
- B. An individual may possess or transport the following live baitfish for personal use as live bait in accordance with R12-4-317. An individual who possesses a valid Arizona fishing license may import these live baitfish from California or Nevada without accompanying documentation certifying the fish are free of disease, or may import these live baitfish from any other state with accompanying documentation certifying that the fish are free of Furunculosis.
 - 1. Fathead minnow (Pimephales promelas);
 - 2. Mosquitofish (Gambusia affinis);
 - 3. Red shiner (Cyprinella lutrensis);
 - 4. Threadfin shad (Dorosoma petenense);
 - 5. Golden shiners (Notemigonus crysoleucas); and

6. Goldfish (Carassius auratus).

- C. An individual who possesses a valid Arizona fishing license may import, transport, or possess live waterdogs for personal use as bait, except in the portion of Santa Cruz County lying east and south of State Highway 82 or the portion of Cochise County lying west of the San Pedro River and south of State Highway 82.
- D. An individual shall not import, transport, move between waters, or possess live crayfish for personal use as live bait except as allowed in 12 A.A.C. 4, Article 4, and except for the portion of La Paz County west of Highway 95 and south of Interstate 10, Yuma County, and on the Colorado River from the Palo Verde Diversion Dam downstream to the southern international boundary with Mexico.
- E. An individual may trap or capture live crayfish as provided in R12-4-313. A person may use live crayfish as bait only in the body of water where trapped or captured, not in an adjacent body of water, except for the portion of La Paz County west of Highway 95 and south of Interstate 10, Yuma County, and on the Colorado River from the Palo Verde Diversion Dam downstream to the Southern international boundary with Mexico.
- F. An individual shall not transport crayfish alive from the site where taken except for the portion of La Paz County west of Highway 95 and south of Interstate 10, Yuma County, and on the Colorado River from the Palo Verde Diversion Dam downstream to the southern international boundary with Mexico.

R12-4-317

Seasons for Lawfully Taking Fish, Mollusks, Crustaceans, Amphibians, and Aquatic Reptiles

- A. Methods of lawfully taking aquatic wildlife during seasons designated by Commission order as "general" seasons are designated in R12-4-313.
- B. Other seasons designated by Commission order have specific requirements and lawful methods of take more restrictive than those for general seasons, as prescribed in this Section. While taking aquatic wildlife under R12-4-313:
 - 1. An individual participating in an "artificial lures and flies only" season shall use only artificial lures and flies as defined in R12-4-101. The Commission may further restrict "artificial lures and flies only" season to the use of barbless or single barbless hooks. A barbless hook is any fishhook manufactured without barbs or on which barbs have been completely closed or removed.
 - An individual participating in a "live baitfish" season shall not use any species of fish as live bait, or possess any species of fish for use as live bait at, in, or upon any waters unless that species is specified as a live baitfish for those waters by Commission order. Live baitfish shall

not be transported from the waters where taken except as allowed in R12-4-316.

- 3. An individual participating in an "immediate kill or release" season shall kill and retain the designated species as part of the bag limit or immediately release the wildlife. Further fishing is prohibited after the legal bag limit is killed.
- An individual participating in a "catch and immediate release" season shall immediately release the designated species.
- An individual participating in an "immediate kill" season shall immediately kill and retain the designated species as part of the bag limit.
- 6. An individual participating in a "snagging" season shall use this method only at times and locations designated by Commission order.
- An individual participating in a "spear or spear gun" season shall use this method only at times and locations designated by Commission order.
- C. A "special" season may be designated by Commission order to allow fish to be taken by hand, or by any hand-held, non-motorized implement that does not discharge a projectile. The "special" season may apply to any waters where a fish dieoff is imminent due either to poor or low water conditions or Department fish renovation activities, or as designated by Commission order.

R12-4-402 Live Wildlife: Unlawful Acts

- A. An individual shall not perform any of the following activities with live wildlife unless authorized by this Chapter or A.R.S. Title 3, Chapter 16:
 - 1. Import any live wildlife into the state;
 - 2. Export any live wildlife from the state;
 - 3. Transport, possess, offer for sale, sell, sell as live bait, trade, give away, purchase, rent, lease, display, exhibit, propagate, stock, or release live wildlife within the state; or
 - 4. Kill any captive live wildlife;
- B. If an individual lawfully possesses wildlife, but holds it in a manner that poses an actual or potential threat to other wildlife, or the safety, health, or welfare of the public, the Department shall seize, guarantine, or hold the wildlife.

R12-4-404

Possession of Live Wildlife Taken Under an Arizona Hunting or Fishing License

A. An individual may take wildlife from the wild alive under a valid Arizona hunting or fishing license only if there is a Commission Order that prescribes a live bag and possession limit for that wildlife and the individual possesses the appropriate license. An individual may possess, transport, place on educational display, photograph, propagate, or kill for personal use any wildlife taken under an Arizona hunting or fishing license, except that live baitfish may be possessed and transported only in accordance with R12-4-316. An individual shall dispose of any wildlife taken under an Arizona hunting or fishing license as prescribed by subsection (B).

- B. An individual who possesses wildlife or offspring of wildlife under this Section shall only dispose of the wildlife or its offspring by giving it as a gift, exporting it to another state or jurisdiction, or as directed in writing by the Department. An individual shall not dispose of wildlife taken as prescribed by this Section or offspring of the wildlife by selling, bartering, trading, or exporting it for commercial purposes. Exported live wildlife and its offspring shall not be sold, bartered, purchased, rented, leased, offered for sale, or used for any commercial purpose. An individual shall not export live desert tortoises (Gopherus agassizii) from the state without written authorization from the Department. The Department shall only authorize an individual to export live desert tortoises to another jurisdiction where they can be legally possessed. An individual may release live wildlife possessed under this Section into the wild, but only if the wildlife is not removed from the area where it was taken.
- C. An individual shall not exceed the possession limit of live wildlife established by Commission Order for that species. Offspring of wildlife possessed under this Section count towards the possession limit. If any offspring of amphibians or reptiles exceed the possession limit, they may be held in captivity for 12 months from the date of birth or hatching. Before or on the day the offspring of reptiles and amphibians reach 12 months of age, the individual that possesses them shall dispose of them by giving them as gifts or as directed by the Department.
- D. An individual may propagate desert tortoises possessed under R12-4-407(A)(1), and may hold offspring in captivity for 24 months from the date of hatching. An individual shall dispose of desert tortoises at the end of the 24 months by giving them as gifts or as directed in writing by the Department.
- E. An individual who possesses live wildlife or offspring of wildlife under this Section shall report the wildlife to the Department as prescribed under R12-4-425 if the wildlife becomes restricted under R12-4-406.

R12-4-801 General Provisions

- A. Wildlife areas shall be established to:
 - 1. Provide protective measures for wildlife, habitat, or both; and
 - 2. Allow for special management or research practices; and
 - 3. Enhance wildlife and habitat conservation.

- B. Wildlife areas shall be:
 - 1. Lands owned or leased by the Commission and managed by the Department, or
 - 2. Federally-owned lands of unique wildlife habitat where cooperative agreements provide wildlife management and research implementation.
 - 3. Any lands with property interest conveyed to the Commission by any entity, through approved land use agreement, including but not limited to deeds, patents, leases, conservation easements, special use permits, licenses, agreement, management agreement, inter-agency agreements, letter agreements, and right-of-entry, where said property interest is sufficient for management of the lands consistent with the objectives of the wildlife area.
- C. Wildlife area designation shall not be given to any private lands, or lands in which private parcels are located, solely for the purpose of protecting private property. Wildlife area designation on private property, or where private property is involved, shall be considered by the Commission only when the Commission and the owners arrive at a mutual agreement that shall not confine or restrict the Department in fulfilling management or research objectives, nor close the area to hunting, trapping, or fishing.
- D. Land qualified for wildlife areas shall be:
 - 1. Lands with unique topographic or vegetative characteristics that contribute to wildlife,
 - 2. Lands where certain wildlife species are confined because of habitat demands,
 - 3. Lands that can be physically managed and modified to attract wildlife, or
 - 4. Lands that are identified as critical habitat for certain wildlife species during critical periods of their life cycles.
- E. The Department may restrict public access to and public use of wildlife areas and the resources of wildlife areas for up to 90 days when necessary to protect property, ensure public safety, or to ensure maximum benefits to wildlife. Closures or restrictions exceeding 90 days shall require Commission approval.
- F. Closures of all or any part of a wildlife area to public entry, and any restriction to public use of a wildlife area, shall be listed in this Article or shall be clearly posted at each entrance to the wildlife area. No person shall conduct an activity restricted by this Article or by such posting.
- G. When a wildlife area is posted against travel except on existing roads, no person shall drive a motor-operated vehicle over the countryside except by road.
- H. Effective May 1, 2000.